

Illinois Department of Natural Resources

<u>Land and Water Conservation Fund</u> <u>(LWCF) Grant Program</u>

2022

<u>Program Information and Application Attachments for</u> <u>Grant Applicants</u>



Equal opportunity to participate in programs of the Illinois Department of Natural Resources (IDNR) and those funded by the U.S. Fish and Wildlife Service and other agencies is available to all individuals regardless of race, sex, national origin, disability, age, religion or other non-merit factors. If you believe you have been discriminated against, contact the funding source's civil rights office and/or the Equal Employment Opportunity Officer, IDNR, One Natural Resources Way, Springfield, Ill. 62702-1271; 217/785-0067; TTY 217/782-9175. The funding sours for the LWCF program is the U.S. Department of the Interior, National Park Service. The address for the civil rights office is: Equal Opportunity Program Director, U.S. Department of the Interior, National Park Service, PO Box 37127, Washington, DC 20013-7127.

FY 2022 LWCF PROGRAM CHANGES

- Beginning with FY 2021 the LWCF will only accept applications electronically.
- All applications will need to be submitted to DNR.RecGrantsApps@illinois.gov. No other form of submission will be allowed or eligible.
- The subject line of your application must include the following:
 - o The name of the unit of local government submitting the application
 - o The program you are submitting the application for
 - o If more than one email must be sent, they must be sequentially numbered
 - o Example: Springfield Park District − LWCF Application − 1 of 2
- This application email address will only be used to accept applications. Inquiries regarding the LWCF grant program should go to http://www.dnr.illinois.gov. Click on on-line services. Make an appointment using our online calendar.
- Any submission that does not include **all documents** in the LWCF Application Checklist will be considered ineligible and will not be reviewed.
- Any submission that does not have the required signatures done as handwritten signatures which can be scanned and should be in **BLUE** ink will be considered ineligible and will not be reviewed.
- To reduce the file size of your electronic submission only the required pages from your master plan and the GATA budget should be included. Be sure to read the instruction portion of this manual for additional guidance.

Table of Contents

Grant Basi	CS	1							
Frequently Asked Questions									
Guidelines to the LWCF Program									
Introduction	5								
I.	I. Revenue								
II.	Distribution	5							
III.	Types of Eligible LWCF Projects	5							
IV.	Types of Ineligible LWCF Projects	5							
V.	Allowable Costs	8							
VI.	Administration	8							
	A. General Responsibility	8							
	B. Eligible Applicants	9							
	C. Applicant Responsibilities	9							
	D. Project Evaluation	9							
	E. Notification of Award	12							
	F. Receipt of Grant Payment	12							
	G. Matching Requirements	12							
	H. Project Billing Requirements	12							
VII.	Availability to Users	13							
VIII.	Implementation of an Approved Acquisition Project	13							
LWCF Co	17								
A. Us	A. Use of LWCF Assisted Land for Outdoor Recreation								
B. Ea	sements	17							
C. Pr	C. Project Identification								
D. Record Retention									
E. Au	E. Audit Requirements								
F. Pr									
G. Availability to Users									
LWCF Project Application and Implementation Process									
LWCF Ap	plication Instructions	23							
LWCF Ap	plication Forms	40							

Grant Basics

Land and Water Conservation Fund (LWCF): The "Land and Water Conservation Fund" (LWCF) is offered annually through the Illinois Department of Natural Resources (IDNR). The LWCF program is a grant program that provides up to 50% funding assistance to eligible, local units of government to acquire land for public outdoor recreation areas.

This manual is designed to provide concise information on the LWCF program and give instructions for making application to the IDNR for grant funding consideration. Read the manual carefully before applying and follow the application checklist and instructions closely. They are the guides for completing an accurate application.

The LWCF program was enacted by Congress in the form of Public Law 88-578, the Land and Water Conservation Fund Act of 1965 (78 Stat. 897). The purpose of the Act was to establish a specific federal funding source to assist federal and state agencies in meeting present and future outdoor recreation needs of the country. To this end, the Act provides funds for federal acquisition and development of public outdoor recreation lands and authorizes a 50% reimbursement grant-in-aid program for state outdoor recreation planning, acquisition and development initiatives.

Funds for the program are derived from a portion of the revenues generated through offshore mineral deposit receipts, user fees at designated federal recreation areas, federal tax on motor boat fuels, and net proceeds from the sale of surplus federal real property.

Each federal fiscal year, LWCF funds appropriated by Congress for the state-side portion of the program are apportioned on a fixed formula basis to the states. Each state, at their own discretion, may further allocate these funds to its political subdivisions to assist with local outdoor recreation acquisition and development projects consistent with approved state outdoor recreation plans. In Illinois, the State's policy is to allocate at least one-half of its annual LWCF apportionment to local government "land acquisition" projects by means of a competitive grant program.

The local agency must still possess the ability to finance the cost of an approved land acquisition project prior to receipt of grant reimbursement funds. Approved projects must be completed by the grant agreement expiration date. Upon satisfactory project completion, the local agency submits a final project billing request to the IDNR showing proof of project completion and project cost/payment. Once a billing request is approved, reimbursement should be issued to the local agency within 30 - 60 days. (Detailed instructions for project billings are included with approved project agreements.)

LWCF grants are awarded through a competitive application process. **Project applications and required attachments must be received electronically by the IDNR no sooner than July 15, 2021. Applications received after 5:00pm on September 1, 2021 will not be considered.** Notification of grant awards is typically announced within the first half of the following year.

Inquiries regarding the LWCF grant program should be directed to the IDNR, Office of Grant Management and Assistance, One Natural Resources Way, Springfield, IL 62702-1272. Web address is http://www.dnr.illinois.gov. Click on on-line services. Make an appointment using our online calendar.

Frequently Asked Questions

How is LWCF funded?

The LWCF program is a federal-financed program through the Department of the Interior, National Park Service (NPS). Funds for the program are derived from a portion of the revenues generated through offshore mineral deposit receipts, user fees at designated federal recreation areas, federal tax on motor boat fuels, and net proceeds from the sale of surplus federal real property.

Who is eligible to apply for LWCF?

Only units of local governments having specific statutory authority to acquire and develop land for public park and recreation purposes are eligible for LWCF assistance.

Does our agency have to be registered under the Grants Accountability and Transparency Act (GATA) to apply for these funds?

Yes, the Grant Accountability and Transparency Act, 30 ILCS 708/1 et seq (GATA) requires all entities requesting grant funding from any State Agency must first be registered in the GATA system. Their website is: https://www.illinois.gov/sites/gata/Pages/default.aspx.

Are there additional forms that must be completed to comply with GATA?

Yes, a GATA Standard Application and a GATA Uniform Budget Template must also be submitted for your application to be considered complete.

What is the maximum amount of funding assistance I can apply for?

IDNR current policy is to limit annual LWCF grant awards to a maximum of \$750,000 per acquisition project. However, counties serving a population exceeding 2.0 million residents shall be eligible for up to \$1.15 million in annual LWCF funding for approved outdoor recreation acquisition and/or development projects. Municipalities with a population exceeding 2.0 million residents are eligible for up to \$2.3 million in annual LWCF funding for approved projects.

How much money is available through the grant program?

This varies and is based on the annual apportionment from the federal government as well as the needs of the State of Illinois for use of the funds for property acquisition.

When is the grant application deadline?

The LWCF program operates on an annual recurring grant cycle. Completed local agency project applications and required attachments must be <u>received</u> by the IDNR during the application period to be considered in that year's LWCF grant cycle or as indicated in the current Notice of Funding Opportunity (NOFO) which can be found in the Catalog of State Financial Assistance (CSFA) at:

https://www.illinois.gov/sites/gata/Pages/default.aspx . Applications received before the opening date or after 5:00 p.m. on the closing date will be considered ineligible – NO EXCEPTIONS. The deadline is final, and no extensions will be given. Project applications not approved for LWCF assistance will not be returned to the local agency. Projects that are not successful in a given grant request cycle may be resubmitted in a subsequent grant cycle if the application is appropriately updated and revised prior to resubmittal. Prior to initiating an application, it is strongly recommended that IDNR grant staff be contacted at 217-782-7481 to discuss the proposed project. Considerable time and effort may be saved by doing so.

Is there an application or award fee?

No, there is no application or award fee required with the LWCF program.

Will LWCF fund development projects?

No, LWCF is only used in Illinois to assist agencies in the acquisition of property to be developed for outdoor recreational purposes.

Can project costs be incurred prior to grant award?

All project costs incurred prior to IDNR approval, are ineligible for LWCF assistance. Only *PROPOSED* acquisitions are eligible for grant assistance. Under specific circumstances, it is possible to receive a waiver for this requirement. The circumstances must be presented to IDNR staff and the NPS and considered appropriate and a waiver issued prior to incurring any project costs.

Can applications be made for multiple grants in the same year? No.

Can a grantee apply to both OSLAD and LWCF for a property acquisition in the same grant year?

Yes, and this is recommended for land acquisition proposals. However, by applying for both funding sources, the grantee is consenting to allow the IDNR to recommend the most appropriate source of funding for the acquisition.

Is a project with multiple sites eligible?

Project proposals must be for a single site; multi-site projects are not eligible.

Are property appraisal costs an eligible project expense?

No, appraisal costs are not an allowable expense in the LWCF program.

What should be done if our project involves a brownfield site? If a local agency's application involves the acquisition of a brownfield site, it is highly recommended that the IDNR grant staff be contacted at 217/782-7481 to discuss.

How are awarded projects selected?

All applications undergo extensive review, including a site visit. After project site visits have been completed, professional staff members score all applications. Projects and scores are then reviewed and approved by IDNR administration. At the completion of this process, an announcement of which projects will be recommended to NPS for funding is made.

How long does it take to award a project?

Recommended projects will be submitted to the NPS during their application cycle. Once NPS has approved the grant, formal announcement from the IDNR will follow. The timing of this usually occurs in the following spring/summer.

Will a Federal Nexus be placed around the boundary of the acquired property?

Yes, U.S. Code: Title 54: Section 200305(f)(3) states that no property acquired or developed with assistance under this section shall, without approval of the Secretary, be converted to other that public outdoor recreation use. Therefore, a federal boundary is placed on the acquired property and any existing park property that it is being added to.

http://uscode.house.gov/view.xhtml?path=/prelim@title54/subtitle2/chapter2003&edition=prelim

What time period is allowed for projects to be completed?

The LWCF agreement will provide for a 2 year time-frame, however it is recommended that the acquisition be completed in one year.

Can I complete my grant application online?

No, due to the recent changes implemented to be compliant with GATA, applications cannot be completed online as our system is no longer operational.

Are electronic copies of the grant application acceptable?

Applications are to only be submitted to DNR.RecGrantApps@illinois.gov for IDNR to receive them. Hard copies are not accepted during this grant round. Handwritten signatures are required on several forms and should be in **BLUE** ink. Maps must be scanned in color.

Who would sign these documents for the applicant?

Signers of these documents must be authorized by their organization to enter into formal contracts. Applicants should keep a copy of the application for their records.

How should the application be presented to IDNR?

Applications are to only be submitted in electronic format beginning with this application cycle.

What documentation is required?

All documentation shown on the LWCF Application Checklist must be included at the time the application is submitted with all required handwritten signatures on all forms that require them. Applications received without all required documents and signatures will be considered ineligible.

What do I do if my file size is to big to send in one email?

If more than one email must be sent, they must be sequentially numbered. See the page labeled "FY 2022 LWCF Program Changes" for further information regarding emailing instructions.

Who can I contact if I have questions?

Illinois Department of Natural Resources

Office of Grant Management and Assistance One Natural Resources Way

Springfield, IL 62702

Email: dnr.grants@illinois.gov

Telephone: (217) 782-7481 Fax: (217) 782-9599

Or make an appointment at DNR's Website: http://www.dnr.illinois.gov. Click on on-line services. Make an

appointment using our online calendar.

Guidelines to the LWCF Program

Introduction and Purpose

The "Land and Water Conservation Fund" (LWCF) program provides up to 50% funding assistance to eligible units of local government for approved land acquisition for public outdoor recreation purposes. The LWCF acquisition program is a reimbursement program based on the IDNR approved market value of a property.

Due to the parallel nature of the OSLAD and LWCF programs, these two programs *used* to be administered similarly by the State with only <u>one</u> project application having been required to be automatically considered for land acquisition funding under both programs. Starting in 2017 with the introduction of GATA, each program must be applied to separately if the applicant wants an eligible land acquisition to be considered under both programs.

I. Revenue

A. Source and Amount

The LWCF program was enacted by Congress in the form of Public Law 88-578, the Land and Water Conservation Fund Act of 1965 (78 Stat. 897). The purpose of the Act was to establish a specific federal funding source to assist federal and state agencies in meeting present and future outdoor recreation needs of the country. To this end, the Act provides funds for federal acquisition and development of public outdoor recreation lands and authorizes a 50% reimbursement grant-in-aid program for state outdoor recreation planning, acquisition and development initiatives.

Funds for the program are derived from a portion of the revenues generated through off-shore mineral deposit receipts, user fees at designated federal recreation areas, federal tax on motor boat fuels, and net proceeds from the sale of surplus federal real property.

Each federal fiscal year, LWCF funds appropriated by Congress for the state-side portion of the program are apportioned on a fixed formula basis to the states. Each state, at their own discretion, may further allocate these funds to its political subdivisions to assist with local outdoor recreation acquisition and development projects consistent with approved state outdoor recreation plans. In Illinois, the State's policy is to allocate at least one-half of its annual LWCF apportionment to local government "land acquisition" projects by means of a competitive grant program.

II. Distribution

Distribution of funds to eligible units of local government will be on a statewide competitive basis, as determined by need, type of project, project costs, and the capability of the project sponsor (applicant) to fund, operate, and maintain the project. Additional considerations are included in the Project Selection Process.

A. Cost Sharing

LWCF will reimburse up to 50% of total approved project costs. The remaining 50% of the costs will be borne by the project sponsor.

III. Types of Eligible LWCF Projects

LWCF grants are available for projects involving the acquisition of land for public outdoor recreation areas. Applications must be for a single project site and the local applicant must be capable of

accomplishing the project in the specified LWCF program time frame. See Section III of the manual for project implementation procedures and timelines.

Eligible projects include, but are not limited to, the following:

- 1. Areas providing frontage on public surface waters or land for creating public water impoundments to promote water-based recreation opportunities.
- 2. Areas of outstanding natural quality where the objective is to preserve the scenic or natural values, including areas of physical or biological importance such as pristine natural areas, sites protecting threatened or endangered species, flood plains, wetlands, geological features, wildlife habitats, or scenic waters, etc.
- 3. Areas for general purpose, public outdoor recreation use such as neighborhood and community park areas, play fields and competitive, non-professional sports facilities, as well as public parklands for passive recreation uses.
- 4. Additions to existing parks, wildlife areas, nature preserves, beaches, and greenways or parkways for public outdoor recreation purposes.
- 5. Linear greenway corridors and abandoned rights-of-way for outdoor recreation purposes.

With the exception of land acquired from school districts, acquisition of land from another public agency is not eligible for LWCF assistance. Funding assistance for the acquisition of surplus school property is limited to 50% of the land's Certified Market Value or actual purchase price, whichever is less.

Acquisition must be in fee simple title or whatever lesser conveyance rights will ensure the desired outdoor recreation use of the project site. Land acquired with LWCF assistance is required to have a covenant placed on the deed at the time of recording that stipulates the property must be used, in perpetuity, solely for outdoor recreation purposes and cannot be sold or exchanged, in whole or part, to another party without approval from the Illinois DNR.

Eligible project costs include land acquisition and associated relocation expenses, and site archaeological surveying costs, if required. **Project incidental costs such as application preparation, appraisal fees, archaeological surveys, attorney fees, consultant fees, and title costs are NOT grant eligible.**

Land acquired with LWCF assistance must have the recreation development proposed in the application initiated within three (3) years following completion of the site acquisition. Furthermore, land acquired with OSLAD assistance <u>must</u> have recreation development completed within (5) five years. Agencies failing to meet this requirement will be prohibited from applying to any of the grant programs administered by the Office of Grant Management and Assistance until the violation is resolved.

In no case shall land acquired with LWCF assistance be closed to public use until development is completed. Between the time of acquisition and development, the site must be open for those recreational purposes that the land can support or that can be achieved with minimal investment.

Please be advised that your agency's failure to proceed with the proposed acquisition may result in a two year debarment from all Office of Grant Management and Assistance grant programs (see DOC-3, first paragraph).

IV. Ineligible LWCF Projects

LWCF funds may **NOT** be used for any of the following:

In general, LWCF assistance is not available for 1) acquisition of land that will function for academic, historic, economic, entertainment or other non-outdoor recreational purposes OR 2) **any** site development costs OR 3) acquisition of land from another public agency (excluding school districts) for park purposes OR 4) applicants with undeveloped project sites (previously acquired with IDNR grant assistance) that are five years or older.

The following examples (non-inclusive) are land acquisition projects <u>not eligible</u> for LWCF grant assistance:

- 1. Acquisition of land from another public agency (excluding school districts) for public park and outdoor recreation/open space purposes.
- 2. Acquisition of land where negotiations and/or legal action, including eminent domain, have been initiated by the project sponsor to acquire the property without IDNR approval or in violation of the federal *Uniform Relocation Assistance & Real Property Acquisition Policies Act of 1970* (49 CFR 24) or the State *Displaced Persons Relocation Act* (310 ILCS 40 et. seq.), as applicable.
- 3. Acquisition of historic sites and structures (exceptions may be made only when it is clearly demonstrated that the acquisition is primarily for outdoor recreation purposes and that the historic aspects are secondary to the primary recreation purposes.)
- 4. Acquisition of museums and conservatories or sites to be used primarily for museums, conservatories or archeological excavations.
- 5. Acquisition of land to help meet a public school's minimum site size requirement as established by State or local regulations.
- 6. Acquisition of areas and facilities designed to be used primarily for semi-professional and/or professional arts and athletics.
- 7. Acquisition of areas and facilities to be used solely for game refuges; fish, animal or plant production purposes and displays; or zoos.
- 8. Acquisition of areas to be used mainly for the construction of indoor facilities. (Also prohibited are areas where existing indoor recreation facilities, if left in place, will not leave sufficient area at the site for the development of outdoor recreation facilities to justify the cost of the acquisition.)
- 9. Acquisition of sites containing luxury lodges, motels, cabins, and similar elaborate facilities which are to be operated by the local agency or a concessionaire to serve the public with food and sleeping quarters.

- 10. Acquisition of agricultural land where the primary purpose is to preserve the agricultural activity (e.g., demonstration farms).
- 11. Acquisition of land where the primary purpose is for storm water retention, wastewater treatment, etc.
- 12. Acquisition of land where the purpose is for a future golf course. (Please note that acquisition of property that contains an existing golf course is eligible.)

V. Allowable Costs

A. Basic Concept

The LWCF Grant Program is a reimbursement grant program for acquisition grants. To be eligible for grant assistance, costs must be incurred within the project period, stipulated by a signed project agreement.

B. Acquisition

Acquisition costs are eligible for reimbursement **if incurred during the grant contract period** and are considered incurred on the date when the earliest of any of the following takes place:

- 1. Participant accepts deed over the project site
- 2. Participant makes full payment for the property
- 3. Participant makes first payments in a series of payments

Project incidental costs such as application preparation, appraisal fees, archaeological surveys, attorney fees, consultant fees, and title costs are NOT grant eligible.

All eligible acquisitions should be done under an approved grant contract. The acquisition must still be completed using state compliance guidelines.

If there are any questions concerning these procedures contact:

Illinois Department of Natural Resources Office of Grant Management and Assistance One Natural Resources Way Springfield, Illinois 62702

Email: dnr.grants@illinois.gov

telephone: (217) 782-7481 fax: (217) 782-9599

VI. ADMINISTRATION

A. General Responsibility

The Office of Grant Management and Assistance will administer the LWCF program and ensure the successful completion of the project. The IDNR Office of Grant Management and Assistance will also inspect projects to ensure compliance with the intent of the program. In addition, IDNR has developed criteria and procedures for selecting projects for funding from LWCF.

B. Eligible Applicants

Any of the following local government agencies are eligible for LWCF assistance:

1. Municipalities, Townships and Counties

- 2. Park Districts
- 3. Conservation Districts
- 4. Forest Preserve Districts

Other local government agencies not listed above but having statutory authority to acquire and develop lands for public park and outdoor recreation purposes may also be eligible for LWCF consideration. Contact the IDNR grant staff to verify an agency's eligibility status if unsure

* Please note: Universities and other schools are NOT eligible for assistance.

C. Applicant Responsibilities

1. Accessibility

One of the goals of the LWCF program is to provide and improve recreational access opportunities for people with disabilities. As such, all facilities assisted with LWCF monies must conform to standards outlined by the Americans with Disabilities Act of 1990 once developed. https://www.ada.gov/2010ADAstandards_index.htm

2. **Ownership**

The local agency must be seeking full "control and tenure" over the project site (fee simple title) to ensure compliance with the outdoor recreation use requirements of the LWCF program.

3. Conflict of Interest

If the project sponsor is a local government, no official or employee of the local government who is authorized in his/her official capacity to negotiate, make, accept, approve or take part in decisions regarding a contract or subcontract in connection with an approved LWCF grant project shall have any financial or other personal interest in that contract or subcontract.

No person performing services for a local government in connection with an approved LWCF grant projects shall have a financial or other personal interest other than his/her employment or retention by the local government in any contract or subcontract in connection with said LWCF grant project. No officer or employee of a person retained by the local government shall have any financial or other personal interest in any real property acquired under an approved LWCF grant project unless that interest is openly disclosed on the public records of the local government and that officer, employee or person has not participated in the acquisition for, or on behalf of, the local government.

D. Project Evaluation

Local project applications are evaluated on a competitive basis since funds available through the LWCF program is typically not sufficient to provide funding assistance for all local acquisition project needs in the State. Funding priorities are determined by several factors that have been established through the Department's statewide outdoor recreation planning process.

The following criteria will be used by the Department for evaluating and ranking grant applications. Each criterion indicates the weighting that will be given to that criterion.

1. <u>Statewide Outdoor Recreation Priorities and Project Need - 60%</u>

a. 35% is based on the extent to which the project addresses the following major outdoor

recreation/conservation priorities identified in the state plan:

- i. protection or enhancement of a State or locally significant natural area, or threatened/endangered species habitat, or an area identified in the Illinois Wildlife Action Plan(https://www2.illinois.gov/dnr/conservation/IWAP/Pages/default.aspx);
- ii. protection or enhancement of significant wildlife habitat;
- iii. protection or enhancement of natural wetland areas;
- iv. promoting conservation education opportunities;
- v. promoting recreational use of Illinois' surface waters;
- vi. protection or recreational use of linear greenways (excluding bike & snowmobile trail construction);
- vii. interagency cooperation in providing and/or effectively utilizing local recreation resources:
- viii. enhancing recreational opportunities for minority and less affluent populations;
- ix. promoting adaptive reuse of properties for open space and park purposes;
- x. use of resource conservation elements and/or native landscaping.
- b. 25% is based on a local "needs assessment" or comparison of 1) the existing supply of recreational facilities per capita for the proposed project component(s) to a statewide median as calculated by the IDNR in its statewide planning process and 2) the existing supply of local open space/parkland acreage, measured in acres/1000 population for particular park types (e.g., neighborhood, community parks, etc.), to the statewide median and 3) the availability of similar park facilities within the proposed project site's service area.* If multiple entities overlap or share the same boundaries within a community, all existing facilities are considered.
- * The current statewide average for the supply of local open space and parkland acreage according to the Illinois Recreation Facilities Inventory (IRFI) is approximately 11.35 ac/1000 population for overall community parkland acreage and approximately 52.69 ac/1000 population for regional parkland acreage. The DNR uses a criteria that approximately 20% of local parkland/open space acreage should be allocated to neighborhood or mini-park facilities serving an area up to ½ mile radius and approximately 80% allocated to community parks serving a community-wide area or up to 2 mile radius in high density urban areas.

A local/regional acreage standard or goal lower than the above indicated statewide median figures may be accepted by the IDNR for a given locality if the variant standard is supported by that agency's comprehensive recreation plan. Verification of a different local/regional acreage standard or goal should be submitted to the IDNR as part of the LWCF application.

- i. Priorities for LWCF acquisition assistance will be given to local agencies with less acreage than the statewide median for the particular type of park and recreation facilities being proposed in the application.
- ii. Priorities for LWCF development assistance is given to local agencies having a park system (supply) that meets or exceeds the current statewide median based on acres/1000 population, parkland diversity and distribution, and where a deficiency of the proposed recreation facilities exists.

Consideration is given to projects that provide the first and only park site in the service area, if the site is the first passive or active site in the service area or if the project provides a brand-new recreational element to the service area.

2. <u>Local Planning - 10%</u>

Consideration is given to projects identified in or consistent with adopted local plans AND where direct public participation in the planning process and/or project proposal is evident. Current plans (less than 5 years old) and grass-roots public participation in the planning process are highest priority. To be fully considered as an acceptable planning document, basic elements such as an overall needs assessment, current facilities inventory and direct constituent input should be included.

Please refer to IDNR's Community Park and Recreation Planning guide for detailed information on planning. It is recommended that a series of public meetings be held for the proposed project. Any additional sources of public input (referendums, surveys, open houses, fundraisers, etc.) are also strongly encouraged.

Projects not identified in local plans that represent unique or unforeseen opportunities are given partial credit IF the proposal is generally consistent with local recreation/open space objectives and strong public support is evident.

(NOTE: The level of public involvement and support for a project is a critical factor considered under this evaluation category.)

3. <u>Site Characteristics and Development Plan - 25%</u>

Projects are evaluated primarily in terms of the project site's suitability for the proposed recreation uses including considerations of 1) physical characteristics such as terrain, drainage, adjacent land uses, soil conditions, vegetation, etc. 2) site accessibility factors including safe pedestrian, bicycle and vehicular access and sufficient parking; and 3) overall site plan considering such factors as creativity, sensitivity to environmental factors, diversity of recreation opportunity, and neatness.

Projects are considered diverse if there is more than one recreational element proposed. The more diverse projects tend to score higher, especially if the recreational elements are of high need based upon criteria stated in A2. All components that formulate a single recreational element are considered one element. For example, site grading, seeding, fencing, dugouts, scoreboard and bleachers are all counted as one element and that is baseball. All components of a play area such as swing sets, climbing walls, jungle gym <u>bars</u>, <u>modular play units</u>, <u>etc.</u> are all counted as one element and that is a <u>playground</u>.

The site development plan submitted should be accurate, neat and show good design.

Infrastructure costs are considered and if these costs are higher than 40% of the total project costs, points will be deducted.

4. **Project Special Considerations - 5%**

The following are also considered in the evaluation of projects:

- i. Projects involving voluntary, third party donations of land or cash (\geq 50% of local share) as part of the project scope.
- ii. Projects providing initial access to, and development of, an undeveloped park site.
- iii. Projects that are part of the overall economic development of an area.
- iv. Previous amount of assistance awarded to the local agency (fair share factor).
- v. Projects being undertaken by newly established recreation agencies or incorporated

- municipalities (5 years old or less)
- vi. Projects improving or increasing necessary recreation opportunities in high density urban areas.

5. **Project Penalty Considerations**

A local agency may be penalized during project evaluation for failure to contact and discuss the proposed project application with IDNR grants staff prior to application submittal, as requested, AND for poor performance in: 1) the execution of previous LWCF projects or 2) responding to IDNR requests for necessary application information, or 3) ability to maintain existing recreation/public facilities, or 4) providing required post-completion compliance certification information regarding prior grant projects.

Applications for funding assistance will not be considered by the Department if 1) an unresolved program violation exists relative to a previous grant project or 2) the local applicant has failed to provide local recreation facilities information as requested by the Department for the Illinois Recreation Facilities Inventory (IRFI).

E. Notification of Award

The Director of the Department of Natural Resources, with his staff, reviews and prioritizes project applications according to the established program rating criteria. The Director makes final decisions concerning LWCF project recommendations to the National Park Service (NPS). Once a decision has been reached, these recommendations will be announced. At that time, the IDNR will apply to NPS on behalf of the applicant. Once NPS approves a project, the applicant will be notified of the grant award status.

F. Receipt of Grant Payment

The LWCF program operates on a matching basis of up to 50% of the grant award based on the certified market value of the property being acquired. No project costs can be incurred until after IDNR approval. In certain circumstances it may be possible to waive this requirement. After project approval and allocation of a fixed grant amount for the project, the local agency must proceed with and complete the proposed acquisition within the 2-year timeframe. Payment of all costs must occur before submitting a final project billing request to the IDNR for reimbursement. Processing of project billings and transmittal of approved grant reimbursement to the local agency takes approximately 30 - 45 days following approval of the billing request by the IDNR.

G. Matching Requirements

Project sponsors will be reimbursed up to 50 percent of the total cost of acquisition up to the approved grant amount. The remaining share of the project costs will be borne by the project sponsor.

H. Project Billing Requirements

Project agreements include as a part of Exhibit B, the Implementation and Billing Requirement Packet that includes forms and directions on how to partially or completely bill on a project. The Implementation and Billing Packet can also be found on-line at:

 $\frac{https://www.dnr.illinois.gov/AEG/Pages/OpenSpaceLandsAquisitionDevelopme}{nt\text{-}Grant.aspx}.$

All awarded grants must provide a billing to the IDNR within one year of the ending date of the grant. Failure to do so will jeopardize the project reimbursement.

VII. AVAILABILITY TO USERS

Projects acquired with LWCF assistance shall be open to all persons regardless of race, color, religion, creed, gender, national origin, age, or disability. This also applies to any lessee or licensee operating within the project area or providing a service to the public including concessions and accommodations.

A. Use Limitations

Project sponsors may impose reasonable limits, with prior state approval, on the type and extent of use of areas and facilities acquired with LWCF assistance when such a limitation is necessary for maintenance or preservation.

B. Access

The IDNR shall always have access to LWCF grant assisted facilities for inspection purposes to ensure the project sponsor's continued compliance with the LWCF guidelines.

C. Concessionaires

Project sponsors may enter into a contract or agreement with responsible concessionaires to operate and/or construct facilities for dispensing food to the public and/or any other services as may be desired by the public and the project sponsor for enjoyable and convenient use of the LWCF grant assisted site. However, the possession, sale or consumption of alcoholic beverages on LWCF grant assisted sites is expressly prohibited.

D. User Fees

User fees are permitted at areas and facilities assisted with program funds; however, they are discouraged. If it is deemed necessary by the project sponsor to levy fees for use of the project facilities, prior approval from the IDNR must be received for the proposed fee schedule. Justification for charging a fee must clearly document that the existing operation and maintenance budget of the project sponsor is not sufficient to cover the cost of properly operating and maintaining the project facility. All fees received must be deposited in a separate account to be used for project facility operation and maintenance as well as future improvements to the facility.

E. Non-Residents

Discrimination based on residence, including preferential reservation or membership systems, is prohibited, except to the extent that the reasonable differences in admission or other fees may be maintained based on residence however may not be more than twice the amount charged to residents.

VIII. IMPLEMENTATION OF AN APPROVED ACQUISITION PROJECT

After an acquisition project is approved by the IDNR for grant assistance, a Programmatic Risk Assessment (PRA) will need to be completed as required by GATA. The PRA reviews certain items from your current Internal Control Questionnaire (ICQ) and additional program specific questions. After the PRA is submitted, a Notice of State Award (NOSA) is posted in the GATA Portal. The NOSA will detail any additional ICQ required Specific Conditions, Grantor Specific Terms, and Project Specific Terms. Awardees must accept the NOSA before a Project Agreement can be created.

The Project Agreement, once issued, will outline approved project costs, maximum grant funds obligated to the project, program compliance responsibilities specified in the NOSA, and general instructions for proceeding with the project acquisition.

The local project sponsor is also instructed at this time to commence with necessary appraisal work as outlined below to determine the "market value" of the proposed project site. Once IDNR has reviewed the appraisal(s) and approved a "market value" for the project site(s), the local agency is authorized to proceed with an "offer to purchase" the project property.

Any acquisition costs incurred prior to IDNR authorization are ineligible for LWCF assistance. Acquisition costs are considered incurred by the local agency on the date when 1) deed, lease or other appropriate conveyance is accepted, or 2) when first partial payment or full payment is made on the project property or to an escrow account/agent for the property. In addition, no purchase agreements, options, etc. should be entered into, nor negotiations begun until the IDNR approves such action. Only purchase agreements/options that have been properly executed within the **six months** prior to the deadline date of the grant program, will be eligible. Entering into options or other type of purchase agreement prior to IDNR approval could cause project ineligibility.

Acquisition projects must proceed in compliance with the federal "Uniform Relocation Assistance and Real Property Acquisition Policies Act of 1970", (PL91-646). Detailed instructions and guidance regarding project implementation are provided by the IDNR at the time of project approval notification. In general, implementation procedures for approved acquisition projects are as follows:

A. At least one "analytical narrative" appraisal is required for each parcel to be acquired (in some instances if the land value is questioned or a very dynamic market exists or appraisal methodology/documentation is suspect, two appraisals may be required at the option of the IDNR).

Advise your hired appraiser(s) how the land being appraised will be acquired (i.e. with **federal** grant assistance). Appraisals must be prepared by a qualified (state licensed) appraiser approved by the IDNR. (With the project application, the local applicant must submit the qualifications of two appraisers for IDNR review). The required appraisal(s) must comply with specifications provided by the IDNR at the time of project agreement execution. Completed appraisals must be submitted to and approved by the IDNR prior to the local agency initiating acquisition negotiations. Appraisals not meeting IDNR specifications will be returned for necessary revisions or, if necessary, a second appraisal may be required as noted previously.

After the market value for each project parcel has been established through an acceptable appraisal and approval received from the IDNR, the local agency must make a formal written offer to the property owner(s) offering the amount established as market value. Failure to offer market value to the seller or show proof of "good faith negotiations" conflicts with the referenced state and federal laws and can jeopardize grant eligibility.

If an agreement to purchase is reached with the seller, a closing is arranged, and fee simple title conveyed to the local agency. No land rights or reservations can be retained by the seller unless approved by the IDNR.

- **B.** If the market value offer is refused and a mutually acceptable negotiated settlement cannot be reached, Eminent Domain proceedings may be initiated. Please note that IDNR concurrence must be obtained prior to the local agency initiating such action.
- C. If the project acquisition involves any type of relocation of individuals, families, personal property, farm operations, not-for-profit organizations, businesses, etc., the local agency must comply with guidelines specified by the Federal Uniform Relocation Assistance and Real Property Acquisition

Policies Act of 1970 (PL 91-646).

- **D.** The local project sponsor must also provide periodic "Quarterly Progress Status Reports" to the IDNR (January 1, April 1, July 1 and October 1) regarding project status. Status reports are <u>MANDATORY</u>. Failure to submit reports may jeopardize grant reimbursement.
- **E.** After acquisition is completed and title to the project property secured, the local agency must submit a billing request to the IDNR for LWCF grant reimbursement. Reimbursement is based upon 50% of the appraised market value of the property(ies) (or actual purchase price in the case of surplus school property) or the approved LWCF grant award, whichever is less. In the event of eminent domain, the Judgment Order establishes just compensation (market value) in determining reimbursement IF sufficient grant funds obligated to the project are available.

An acceptable billing request includes the following documents:

- 1. Signed Acquisition Project Billing Form and Certification Statement,
- 2. Copy of recorded Deed (preferable warranty) (LWCF Declaration of Use Restriction and covenants on property deed must be incorporated) (*Judgment Order & Condemnation Petition for "eminent domain" cases*),
- **3.** Title Insurance Policy in the amount of the CMV for the acquired property,
- **4.** Billing Certification Statement,
- **5.** Parcel Tabulation,
- **6.** Evidence of written market value offer to seller or other proof of "good faith negotiations",
- 7. Copy of canceled check as proof of payment,
- **8.** Executed (Title Affidavit),
- **9.** Copy of final plat map signed by local agency,
- 10. Color map with property boundary shown signed by local agency,
- 11. Photograph of grant acknowledgment sign at site,
- 12. Statement of Just Compensation and/or Waiver of Rights to Just Compensation, and
- **13.** Declaration of Use Restriction and Covenant on Property Deed.
- **F.** To ensure expedient completion, acquisition projects generally proceed in accordance with the timelines example shown on the following page.

EXAMPLE ACQUISITION PROJECT TIMELINE

RESPONSIBILITY OF	TASK DATES	TASK						
Local Agency	May 1 - July 1	Grant application submitted to IDNR						
Local Agency	May 1 - July 1	Appropriate submittals to Areawide Clearinghouse and IL Dept. of Agriculture, if applicable. (simultaneous with full application submittal to IDNR Grants)						
IDNR	July - October	Staff review for application deficiencies						
Local Agency & DNR	October / November	IDNR review of applications						

Grant awards may be announced anytime within the year following submittal. It is imperative that property not be acquired prior to official authorization from IDNR. This includes the entering into of options, contracts, condemnation proceedings, or other types of action that commits the local agency to acquire the land. Projects violating the above could become ineligible for assistance.

RESPONSIBILITY OF	TASK DATES	TASK
IDNR	December - January	Possible project approval (or disapproval) notification and timeline start date for approved projects. Project Agreement issued to local agency authorizing approved grant amount and local agency instructed to initiate necessary appraisal work.
Local Agency	April / May	Completed appraisal(s) submitted to IDNR
IDNR	May / June	Appraisal(s) reviewed and when acceptable, local agency authorized to make written offer of approved Market Value and transmit Summary and Offer to Purchase (S & O) form to property owner, (Necessary forms and acquisition instruction will be provided by the IDNR)
Local Agency	July / August	Local agency submits to IDNR evidence that CMV has been offered to property owner
Local Agency	November / December	Local agency must notify IDNR whether land to be acquired has been 1) closed at CMV, 2) closed at negotiated price, or 3) condemned under Eminent Domain and copy of complaint submitted to the IDNR
Local Agency	Within next 3 months	Acquisition completed and reimbursement billing request submitted to DNR. (Acquisitions involving condemnation, excluded)

NOTE: Projects involving the displacement of any persons or businesses must contact the IDNR grant staff for additional information regarding relocation procedures. Relocation payments to displaced persons or businesses must be completed within 6 months following project property acquisition in order to be considered for LWCF grant eligibility.

LWCF Compliance for Approved Projects

General LWCF Compliance Requirements for Approved Projects

A. Use of LWCF Assisted Land for Outdoor Recreation

Property acquired with LWCF grant assistance SHALL NOT BE UTILIZED OR DEVELOPED FOR ANY USE OTHER THAN PUBLIC OUTDOOR RECREATION as stipulated in the signed Project Agreement and in 17 IL Adm. Code 3025 and 3030. Land acquired with LWCF assistance shall be operated and maintained, in perpetuity, for public outdoor recreation use. All farming operations and non-recreation uses shall cease.

The extent of land included under the non-conversion provisions of the LWCF program for an approved project is determined at the time of project approval and delineated on an approved "project boundary" map attached to the Project Agreement. Regardless of the amount of grant assistance provided, the approved "project boundary" area shall, at a minimum, consist of a viable outdoor recreation area capable of being self-sustaining without reliance upon additional recreation areas. Except in unusual cases where it can be shown that a lesser unit within a larger park/preserve site is clearly a self-sustaining outdoor recreation resource comprising a logical management unit, the "project boundary" will encompass the entire park/preserve area of which the project site is part. (e.g., grant assistance to improve and/or acquire only a portion of a park site will normally require the entire park site being included within the "project boundary".)

Any conversion of land located within the approved "project boundary" from public outdoor recreation use must have the written approval from NPS and IDNR prior to actual conversion. Any conversion that takes place on LWCF assisted lands constitutes a violation of 17 IL Adm. Code 3030, as applicable, and the signed Project Agreement, and requires the local agency to acquire or provide comparable replacement land in lieu of the converted property. The NPS and the IDNR shall be the sole judges in determining the acceptability of comparable replacement land(s). IDNR grant funding will not be provided to assist in the acquisition of required replacement land.

NOTE: The approved site development plan, submitted with the project application, is also considered a static and binding document. Any major deviations from that approved plan without prior IDNR approval OR failure to initiate development of lands acquired with LWCF assistance within a three (3) year period for outdoor recreation use in general accordance with the approved plan may constitute a "conversion" violation requiring mitigation as stipulated herein.

B. Easements

No easements, roadway dedications, leases or other such land encumbrances, including surface disturbance from the extraction of minerals, or actual land transfers shall take place on LWCF assisted lands per 17 IL Adm Code 3030, without prior written approval from the IDNR. If there are plans for any such agreements for exchanges or transfers of land, or the granting of easements or leases, IDNR must be notified prior to the consummation of the agreements. Until the IDNR advises that the exchange or encumbrance has been approved, no action must be taken to finalize the proposed transaction. If said transaction takes place without approval, such action will constitute a "conversion" violation as outlined in Item A above.

C. Project Identification

Acknowledgment of LWCF assistance at the project site is required. All local project sponsors will receive an 12" x 12" or smaller sign depicting the LWCF logo prior to the final project billing and grant reimbursement. This sign or similar Acknowledgment furnished by the local agency must be posted at the entrance to the project site per program requirements where it can easily be seen by users and visitors.

D. Record Retention

- 1. All financial records and related supporting documents pertinent to a LWCF project must be retained by the local agency for a period of three (3) years following final grant payment. These records shall be retained beyond the three (3) year period if audit findings remain unresolved.
- **2.** For purposes of local record retention, local agencies may substitute microfilm copies or electronically stored documents in lieu of original records.
- 3. All project records shall be available for examination by duly authorized representatives of the Illinois Department of Natural Resources, National Park Service, Illinois Auditor General's Office or the Attorney General's Office for the purpose of making audits, excerpts and transcripts.

E. Audit Requirements

Local agencies are required to comply with Auditing Standards set by the Administrative Rule for the Grant Accountability and Transparency Act (GATA) 44 IL Admin Code 7000.90 (link). Guidance can be found on the GATA webpage in the Resource Library at:

(https://www2.illinois.gov/sites/GATA/Documents/Resource%20Library/GATA%20Audit%20Requirements%20-%20For%20Resource%20Library.pdf)

A copy of the audit must be provided to IDNR, upon request, OR if any findings (irregularities) involving the Museum Capital grant are reported in the audit. The audit must be conducted by an independent public accountant, certified and licensed by authority of the State of Illinois and conducted in accordance with generally accepted auditing standards adopted by the American Institute of Certified Public Accountants (AICPA, 1985).

Procurement of the necessary audit(s) is the responsibility of the public museum and can follow established local procurement procedures, provided those procedures promote an open and competitive environment.

F. Project Inspection

Periodic site inspections are made by representatives of the IDNR as required during project execution and after project completion to ensure continued program compliance. The following points are taken into consideration:

- **1.** Retention and Use Is the property being used for the purpose identified in the approved project agreement.
- **2.** Appearance Is the property attractive and inviting to the public and the quality of the area being maintained?
- **Maintenance** Is upkeep and repair of facilities adequate? Is there evidence of poor workmanship or use of inferior quality materials or construction? Is vandalism a problem?
- **4.** <u>Management</u> Does facility staffing/servicing appear adequate?
- **5.** <u>Availability</u> Is there evidence of discrimination? Is the property readily accessible and open to the public during reasonable hours and times of the year?
- **6.** <u>Signing</u> Is the area properly signed to allow for user information and safety, and acknowledge LWCF assistance?

G. Availability to Users

1. Discrimination on the Basis of Race, Color, Creed, National Origin, Sex, Age or Disability

Recipients of LWCF financial assistance are required to comply with the requirements of Title VI of the Civil Rights Act of 1964, Section 504 of the Rehabilitation Act of 1973 as amended, the Age Discrimination Act of 1975, the Civil Rights Restoration Act of 1988,

(P.L. 100-259), and the Americans with Disabilities Act of 1990 (PL 101-336) to the extent that no person in the United States shall, on the grounds of race, color, creed, national origin, sex, age or disability be excluded from participation in, be denied of, or be otherwise subjected to discrimination in any program or activity provided by that agency. Areas affected by these requirements include, but are not limited to, the following:

- a. programming;
- b. facility use, planning and construction;
- c. employment practices;
- d. planning and/or advisory groups; and
- e. fee structures.

A local agency first agrees to comply with the referenced anti-discrimination and accessibility laws when a completed "Resolution of Authorization" (DOC-3) is submitted as part of the LWCF grant application. This signed form provides the IDNR with reasonable assurance that all requirements imposed by said anti-discrimination and accessibility laws will be met and any non-compliance will be corrected.

Further, once a local agency has received LWCF assistance, the following additional and continuing administrative requirements must be met:

a. Notify the public that local programs and facilities are herein after offered and operated on a non-discriminatory basis in accordance with the referenced anti-discrimination and accessibility laws.

- b. Notify the public of the right to file a complaint should any person believe they have been subjected to discrimination as prohibited by these laws.
- c. Establish a procedure for processing discrimination complaints.
- d. Include anti-discrimination, accessibility and equal opportunity statements as well as information regarding methods for filing complaints in all program materials, posters, brochures, contracts, leases, etc., used by or distributed to the general public.
- e. Where an appreciable number of people do not speak or understand English, it may be necessary to prepare printed materials in other appropriate languages or employ bilingual staff in order to inform the non-English speaking community of the availability of programs, facilities and services.
- f. Where private organizations or institutions participate in or utilize the facilities of the local agency, secure a signed assurance from the organization that its program(s) or activity will be operated on a non-discriminatory basis in compliance with the referenced laws.
- g. Make a good faith effort to include minority representatives in the membership of any planning and/or advisory group.
- h. Ensure facility development and maintenance are comparable in all sectors (minority and majority areas) of the community.
- i. Take necessary steps to equalize fees charged for program participation and facility usage throughout the community.
- j. Maintain a file that documents the local agency's efforts to comply with the requirements of Title VI, Section 504 and the Age Discrimination Act. These files may be examined as part of "Non-Discrimination Compliance Reviews" conducted by authorized representatives of the Illinois Department of Natural Resources.

Agencies interested in receiving more detailed information concerning these guidelines may obtain a copy by writing:

Illinois Department of Natural Resources Equal Employment Opportunity Officer One Natural Resources Way Springfield, IL 62702

2. Discrimination on the Basis of Residence

For properties acquired or developed with LWCF assistance, discrimination on the basis of residence, including preferential reservation, membership or annual permit systems is prohibited except to the extent that reasonable differences in admission and other fees may be maintained on the basis of residence.

Fees charged to non-residents **cannot exceed twice that charged to residents**. Where there is no charge for residents, but a fee is charged to non-residents, non-resident fees cannot exceed fees charged for residents at comparable state or local public facilities. Reservation, membership or annual permit systems available to residents must also be available to non-residents and the period of availability must be the same for both residents and non-residents.

These provisions apply only to the recreation areas listed in the project agreement. Non-resident fishing/hunting license fees are excluded from these requirements.

3. Accessibility for the Disabled

All facilities constructed with or later developed on property acquired with State LWCF assistance must be developed and designed to accommodate full accessibility standards as per the Illinois Accessibility Code (April 1997) and the "Americans with Disabilities Act" Accessibility Guidelines (ADAAG). https://www.ada.gov/

Although the Illinois Accessibility Code standards do not address <u>specific</u> criteria for accessibility involving all outdoor recreational facilities, there is a reference to "Recreational Facilities" on Pg. 87 of the Code. A copy of the Illinois Accessibility Code may be obtained by calling (217) 782-2864 (Springfield) or (312) 814-6000 (Chicago) or at:

 $\underline{https://www2.illinois.gov/cdb/business/codes/IllinoisAccessibilityCode/Pages/default.aspx.}$

To supplement this information, the U. S. Architectural and Transportation Barriers Compliance Board pursuant to ADA has developed final guidelines for recreation facilities and outdoor developed areas. Copies of the guidelines can be obtained by writing to: *Access Board, Recreation Report, 1331 "F" Street, N.W., Suite 1000, Washington, D.C. 2004-1111. Tele: 202/272-5434 or 800/514-0301 or contact their web site at www.access-board.gov.*

LWCF Project Application and Implementation Process

- 1. **APPLICATION SUBMISSION** The project applicant submits the application to the Illinois Department of Natural Resources (IDNR) during the application period indicated in the NOFO. Receipt of the application is acknowledged and OGMA staff reviews the proposal to determine the applicant's and the project's eligibility. The application is also checked for completeness. If it is found to be incomplete or unacceptable, the application will be considered ineligible.
- 2. **SITE VISITS AND REVIEW** within approximately three months of application acceptance All eligible proposals are reviewed by OGMA staff. Site visits are conducted for all proposed projects. Projects are then scored by the review team.
- 3. **NATURAL RESOURCES ADVISORY BOARD (NRAB) REVIEW** The highest scoring projects will present those projects to NRAB committee. The NRAB committee will then make their recommendations to the IDNR Director. When this process is complete, the Director of IDNR reviews and approves or modifies the staff and NRAB funding recommendations.
- 4. RECOMMENDATIONS AND APPROVAL Project sponsors are notified in writing of the status of the application(s). After an acquisition project is approved by the IDNR for grant assistance, a Programmatic Risk Assessment (PRA) will need to be completed as required by GATA. The PRA reviews certain items from your current Internal Control Questionnaire (ICQ) and additional program specific questions. After the PRA is submitted, a Notice of State Award (NOSA) is posted in the GATA Portal. The NOSA will detail any additional ICQ required Specific Conditions, Grantor Specific Terms, and Project Specific Terms. Awardees must accept the NOSA before a Project Agreement can be created.

Project sponsor may not begin the project until a project agreement is awarded between IDNR and the project sponsor. If the proposal(s) is not selected, the applicant will be notified. Applications are not returned.

- 5. **AGREEMENT** The Project Agreement, once issued, will outline approved project costs, maximum grant funds obligated to the project, program compliance responsibilities specified in the NOSA, and general instructions for proceeding with the project acquisition. A contract is signed to assure that the applicant will complete the project within 24 months and be eligible to receive 50% reimbursement. The contract is between the state (IDNR) and the project sponsor. After the signing of the agreement, a copy will be sent to the project sponsor.
- 6. **PROJECT IMPLEMENTATION** The project sponsor may proceed with project acquisition after completing any additional steps required. Reimbursement requests may be made after funds have been expended.
- 7. **PROJECT COMPLETION** The project should be completed within 24 months. A site inspection may be made after the project is complete. A LWCF acknowledgement sign must be posted in a conspicuous location when the project is complete. The required sign or specifications for its construction will be furnished by the IDNR.

LWCF Application Instructions

** PLEASE READ THOROUGH	ILY	* *
-------------------------	-----	-----

Prior to preparing an application for LWCF consideration, it is highly recommended that IDNR grants staff be contacted to informally discuss eligibility and merits of the project proposal.

This manual is provided as a .pdf file with fillable applications forms that can be opened and accessed using Adobe. The final application must be submitted electronically to the IDNR at: DNR.RecGrantApps@illinois.gov

The application must be submitted to the IDNR by 5:00 p.m. on the date indicated on the Notice of Funding Opportunity (NOFO). Documents requiring signatures must contain handwritten signatures on all forms. Digital signatures are not allowed.

Application material will be further utilized by the IDNR. Due to equipment limitation, maps and drawings should be limited to $8\frac{1}{2}$ " x 11" whenever possible, but <u>never</u> larger than 11" x 17".

Application material must be scanned in the order shown on the LWCF Application Checklist.

Signatures, photographs and maps must be in color.

Instructions: GATA Uniform Application

Item

1. Agency Completed Section – This section (1-15) either has been or will be completed by the IDNR.

2. Applicant Completed Section

- a. <u>Applicant Information</u> (16-21) complete all areas and be sure they are the same as how your information is entered into the GATA registration portal.
- b. <u>Applicant's Organizational Unit</u> (22-23) if you are a subdivision of a larger organization include that information here.
- c. <u>Applicant's Name and Contact Information for Program Matters</u> (24-31) the information included here is for the person who on a day to day basis can answer questions regarding the status of the grant or any other grant related question.
- d. <u>Applicant's Name and Contact Information for Administrative Matters</u> (32-39) the information included here is for the person who is the administrator over the agency and has the authority to enter said agency into contractual agreements. (ie: mayor, executive director, etc.)
- e. <u>Areas Affected</u> (40-42) since maps are already a requirement for this application include only written information for the actual location of the project (city, county, multiple counties, etc.). Legislative and Congressional Districts should include both State and Federal information for both the Applicant and the project location.
- f. Applicant's Project (43-45)
 - 43 Enter the project title
 - 44 Proposed term is: Start Date Upon Execution End Date 2 years from application date.
 - 45 self-explanatory.
- g. <u>Applicant Certification</u> (46-54) mark the box "I agree". The authorized representative should be the same person noted in d. above.

Instructions: GATA Grant Budget Template

Instructions provided by GATU:

This form is used to apply to individual State of Illinois discretionary grant programs. Applicants should submit budgets based upon the total estimated costs for the project including all funding sources. Pay attention to applicable program specific instructions, if attached. The applicant organization should refer to 2 CFR 200, "Uniform Administrative Requirements, Cost Principles, and Audit Requirements for Federal Awards" cited within these instructions.

You must consult with your Business Office prior to submitting this form for any award restrictions, limitations or requirements when filling out the narrative and Uniform Budget Template.

SECTION A – BUDGET SUMMARY FOR STATE OF ILLINOIS FUNDS

All applicants must complete Section A and provide a break-down by the applicable budget categories shown in lines 1-17. **Please read all instructions before completing form.**

For an acquisition grant use line 15 "Grant Exclusive Line Item" and label it as Land Acquisition.

Provide a total requested State of Illinois Grant amount for each year in the Revenue portion of Section A. The amount entered in Line (a) will equal the total amount budgeted on Line 18 of Section A.

All applicants must complete Section A and provide a break-down by the applicable budget categories shown in lines 1-17. Line 15 should be used as described above for land acquisition.

Line 18: Show the total budget request for each fiscal year for which funding is requested.

Please use detail worksheet 15 and narrative section for further descriptions and explanations of budgetary line items

Section A (continued) Indirect Cost Information: (This information should be completed by the applicant's Business Office). If the applicant is requesting reimbursement for indirect costs on line 17, the applicant's Business Office must select one of the options listed on the Indirect Cost Information page under Section-A.

SECTION B – BUDGET SUMMARY FOR NON-STATE OF ILLINOIS FUNDS

The applicant is required to provide cost-sharing or matching funds or other non-State of Illinois resources to the project; therefore the applicant must provide a revenue breakdown of all Non-State of Illinois funds in lines (b)-(d). the total of "Non-State Funds" should equal the amount budgeted on Line 18 of Section B. Since a match percentage is required, the amount should be entered in this section.

Line 15 should be used for each project year, for which matching funds or other contributions are provided, and show the total contribution for each applicable budget category.

Line 18: Show the total matching or other contribution for each fiscal year.

Page 4 must include handwritten signatures.

<u>SECTION C – BUDGET WORKSHEET & NARRATIVE – (Attach separate sheets)</u>

Using Page 20 of the Budget Template #15 "Grant Exclusive Line Item" you will describe this as Land Acquisition. In the itemized breakdown, provide the description and amount for the total requested from the State and the total your organization will be providing as match in the "Non-State Total". Provide a brief narrative as required.

[Please review cost sharing and matching regulations found in 2 CFR 200.306.]

If the applicant is requesting reimbursement for indirect costs on line 17, this information should be completed by the applicant's Business Office. Specify the estimated amount of the base to which the indirect cost rate is applied and the total indirect expense. Depending on the grant program to which the applicant is applying and/or the applicant's approved Indirect Cost Rate Agreement, some direct cost budget categories in the applicant's grant application budget may not be included in the base and multiplied by your indirect cost rate. Please indicate which costs are included and which costs are excluded from the base to which the indirect cost rate is applied.

Provide other explanations or comments you deem necessary.

§200.308 Revision of budget and program plans

(e) The Federal/State awarding agency may, at its option, restrict the transfer of funds among direct cost categories or programs, functions and activities for Federal/State awards in which the Federal/State share of the project exceeds the Simplified Acquisition Threshold and the cumulative amount of such transfers exceeds or is expected to exceed 10 percent or \$1,000 per detail line item, whichever is greater of the total budget as last approved by the Federal/State awarding agency. The Federal/State awarding agency cannot permit a transfer that would cause any Federal/State appropriation to be used for purposes other than those consistent with the appropriation.

Instructions: LW/DOC-1, General Project Data

Item

- 1. Enter title of proposed project (limit title to 36 spaces or less). (i.e. Central Park Development)
- 2. Enter name of local government agency sponsoring the proposed project. Include all contact information requested.
- 3. Self-explanatory.
- 4. Enter name of county and township where project is located. If the project is located in more than one county or township, indicate name / # of each.
- 5. Self-explanatory.
- 6. Self-explanatory.
- 7. Self-explanatory.
- 8. Briefly describe the property to be acquired or facilities to be developed (be specific). Include site location. If proposed project is part of a larger recreational complex, also describe relationship of the proposed project to total park area. Do not type in "See Attached" in this section.
- 9. <u>Acquisition Costs</u> Enter the total estimated cost of the project and amount of LWCF assistance requested. Estimated relocation costs must be included in the original application to be eligible for reimbursement. Land acquisition and relocation costs must correspond to amount(s) shown on DOC-2.
- 10. Enter the source(s) of local matching funds for this project.
- 11. a) Enter the total amount of open space/parkland acreage available for public outdoor recreation use within the local agency's jurisdictional boundary. This figure should reflect <u>ALL</u> available public recreation land and <u>not</u> just those owned/leased by the applicant. Do not include golf course acres, school sites, private clubs or state parks. NOTE: School property, including school playgrounds and ballfields, should <u>not</u> be included unless a lease agreement is in effect between the applicant and the school district. If so, provide a copy of the lease agreement.

Only Forest Preserve Districts and Conservation Districts should include state and federal park acres available within the County.

- ALSO, submit a local street map showing the location of <u>ALL</u> recreational land (except school property unless a lease agreement is in effect) and attach a listing (matrix) of the park areas showing name, size and recreation facilities available at each site and whether each site is considered a "neighborhood", "community" or other type (classification) of park. (See example below)
- b) Enter amount of recreational land (in acres) owned and/or leased by local agency. Identify those areas on the map submitted as part of Item 11a.
- 12. If applicable, indicate the applicant's **adopted** goal or standard for public open space/park acreage per 1000 population. *Submit page(s) from local plan/ordinance to substantiate*.
- 13. For each major recreation facility proposed for construction as part of a development project application or planned as future development in the case of an acquisition project, provide information on the EXISTING SUPPLY of such public recreation facilities (whether managed by the applicant or not) currently available within the applicant's jurisdictional boundaries. The most current Useful Life Criteria document is an addendum to the manual.
- 14. If any other grant assistance has been previously given or promised for work within the boundaries of the proposed project site, list granting agency, project number and amount of assistance. This should include previous OSLAD funding and federal Land & Water Conservation Fund assistance.

EXAMPLE MATRIX GROUP BASEBALL FOOTBALL TENNIS BASKETBALL PASSIVE FISHING PICNIC PLAY SOCCER SKATING GARDEN GOLF OCATION/PARK TYPE (ACRES) FIELD FIELD FIELD COURT AREA AREA VINI-PARKS Ben Allison Park .75 Crescent Park 0.59 Glos Memorial Park 1 30 Jaycee Tot Lot 0.40 Kiwanis Park SUBTOTAL NEIGHBORHOOD PARKS Crestview Park 10 96 Manone Davis Park 3.20 12.87 Conrad Fischer Park . Pioneer Park 4.30 10. Salt Creek Park 10.00 11. Van Voorst Park 2.80 3.20 12. Washington Park 3. Wild Meadows Park 5.50 SUBTOTAL

COMMUNITY PARKS															
14. Berens Park	55.47		3	1	5		3	4	1	2	1	1			
15. Butterfield Park	25.40		3	1	4	1	1	3	1						
16. East End Park	14.52	1	2	1	3		1	4	1						
17. Eldridge Park	41.20			2	1		2	3	2	1	1				1
18. Plunkett Park	16.50			1	3	1	1								
19. Wilder Park	17.22		3	1				4				2			
20. York Commons	10.07	1		1	1		1		1						
SUBTOTAL	180.38														
LINEAR/SPECIAL USE AREAS															
21. Maple Trail Woods	89.26											1	1		
22. Sugar Creek Golf Course	43.32													1	
23. Wild Meadows Trace	48.70			1								1	1		
24. The Abbey	1.89														
SUBTOTAL	183.17														
NON-RECREATION AREAS															
25. Maintenance Center	1.17														
SUBTOTAL	1.17														
OTHER PUBLIC OPEN SPACE															
26. Elmhurst Public Schools (11)	36.90			7	10	2	1								
28. Wagner Community Center	3.97						1		1						
29. Cry Reservoir	9.39											1			
30. Cricket Creek Forest Preserve	165.64			1								1	1		1
SUBTOTAL	215.90														
GRAND TOTAL	645.49	2	15	26	39	4	15	23	12	5	3	11	3	1	2

INSTRUCTIONS: LW/DOC-2, Acquisition Data

NOTE: Title to the project property proposed for acquisition (including donation property) MUST

NOT be taken by the local project sponsor prior to LWCF grant approval, unless otherwise

approved by DNR.

Item

1. Enter name of local government agency sponsoring the proposed project.

2. Enter title of proposed project.

3. List all existing structures on the property to be acquired and briefly describe their condition. Also indicate if anyone is currently residing or storing personal property on the site and the intended disposition and/or use of the structures once the property is acquired. LOCATE AND IDENTIFY ALL STRUCTURES ON THE PREMISE PLAT MAP.

If no structures exist, please check the box.

4. ACQUISITION SCHEDULE -

Code: Code letters are located at the bottom of chart. For Acquisition Projects, code

parcels as to the anticipated means of acquisition.

Parcel ID Number: Provide Parcel Identification Number (PIN) as shown on your counties

property roles. (A parcel is defined by individual ownership. A project may

contain numerous parcels within its scope.)

Acreage: Total acres contained in each parcel.

Est. Acq. Costs: Indicate the estimated value of each parcel.

Relocation Costs: If your project involves the displacement of individuals, families, businesses,

farms, not-for-profit organizations and/or personal property, indicate the anticipated costs of relocation for each parcel. (Refer to pages 51 & 52 for

additional information.)

5. <u>ACQUISITION STATUS</u> - Complete a, b, c, d, & e as they apply to the project. Any inaccuracies in reporting the acquisition status or entering into any of these actions, excepting leases, prior to IDNR approval may cause LWCF ineligibility.

6. Provide GPS (Global Positioning System) Coordinates for the site. Ideally, the reading should be taken near the proposed park entrance.

GPS Coordinates should appear as (Deg./Min./Sec./Dir.) for both Latitude and Longitude.

INSTRUCTIONS: LW/DOC-2a Budget Narrative and Cost Analysis

NOTE: Information requested on this form is required by the National Park Service and is necessary should this application be awarded a grant.

Item

1. Enter name of local government agency sponsoring the proposed project.

2. Enter title of proposed project.

3. Acquisition Cost Analysis

Parcel ID Number: Provide Parcel Identification Number (PIN).

Acreage: Total acres contained in each parcel.

Est. Fair Market Value of Parcel: Provide the FMV for each parcel listed.

Est. Value of Non-Rec Improvements: Provide the value of all non-recreational property

improvements on this parcel.

Est. Relocation Costs: If your project involves the displacement of individuals,

families, businesses, farms, not-for-profit organizations and/or personal property, indicate the anticipated costs of relocation for each parcel. (Refer to pages 51 & 52

for additional information.)

Est. Grant Eligible Purchase Price: Indicate the estimated grant eligible cost of each parcel.

(50% of parcel cost up to grant limits.)

Other Expenses: If the project sponsor is going to provide any additional

funds over the grant limit, it should be listed here.

5. Project Cost Narrative

Explain how was the estimated value of this property determined? Was there an Appraisers Opinion of Value? Include name of appraiser or realtor used to determine the property value? What did they use to determine that? Comparative Sales; Highest & Best Use; Surrounding Property; Regional Trends?

Provide a copy of your Appraisers Opinion of Value or other method used to determine your Estimated Fair Market Value.

INSTRUCTIONS: LW/DOC-3, Resolution of Authorization

- 1. Enter name of local government agency sponsoring the proposed project.
- 2. Enter title of proposed project.
- 3. Complete the blanks in the document with the project sponsor's name.
- 4. Add the date the resolution was authorized.
- 5. Have the document attested to.
- 6. The document must have a handwritten signature by the local agency's chief elected official.

INSTRUCTIONS: LW/DOC-4, Development Cost Estimate

THIS FORM SHOULD CORRESPOND <u>EXACTLY</u> WITH THE PROPOSED **FUTURE** DEVELOPMENT AS INDICATED ON YOUR SITE DEVELOPMENT PLAN (ATTACHMENT A-3). All Acquisition project must indicate what type of development is planned for the site and what the estimated expenditures should be.

- 1. Enter name of local government agency sponsoring the proposed project.
- 2. Enter title of proposed project.
- 3. <u>Development Item</u> Give a brief concise description of each major project component.
- **4.** Estimated Cost Estimate the cost of each component, then enter the total development cost (which may include architectural/engineering fees) on the last line. **Also,** be aware that an archaeological reconnaissance survey may be required prior to project construction so costs for such work should be allocated and costs for CPA Report as outlined.

SEE EXAMPLE ON FOLLOWING PAGE.

EXAMPLE

3. DEVELOPMENT ITEM 4. ESTIMATED COST \$25,000.00 Tennis Courts \$12,500.00 Tennis Court Lighting Picnic Shelter - 20' X 48' pre-fab \$20,000.00 Picnic Shelter construction & Electrical \$ 8,500.00 Playground Equipment \$20,000.00 \$ 4,000.00 Playground Surfacing Playground Installation \$12,000.00 Landscape Architect Design Fee \$10,200.00 **CPA Report Costs** \$ 1,400.00 TOTAL ESTIMATED COST \$113,600.00

5. Provide a quarterly expenditure schedule for the grant funds to the best of your knowledge or ability. Use quarterly time increments. For example: Year 1, Quarter 1 = \$10,000 engineering fees. Year 1, Quarter 2 = \$0.0 design phase, etc. The project sponsor is not bound to this schedule and revisions can be made during the course of the project as necessary.

BOND FINANCE PROGRAM from the Illinois Finance Authority

Description:

The Illinois Finance Authority through the "Bond Finance Program" provides low-cost loans to local governments that seek local share financing for approved LWCF projects. However, success in receiving an LWCF grant is not a requirement for participation in the Bond Finance Program. If a local agency is not awarded LWCF funds, the Bond Bank is still available to provide, if feasible, 100% loan financing for the project.

Through the Bond Finance Program, the Finance Authority makes loans to local governments at preferred tax-exempt rates and lower up-front costs with flexible repayment terms. Loans are funded through the sale of Illinois Finance Authority bonds.

Eligibility:

All cities, townships, villages, counties, park districts and special purpose districts located outside Cook County AND excluding "home-rule" municipalities.

Procedures:

Local governments borrow funds through the Bond Finance Program on a pooled basis. Pooled financing includes multiple borrowers and takes place regularly in June and December. Applications are accepted and approvals are granted at no cost or obligation throughout the year.

Fee: Up-front costs range from 1.3% to 1.8% of the amount borrowed for a five (5) year to 30

year term, respectively. Costs may be covered through the borrowing.

Program Contact: To discuss project financing needs or request additional information and an application

packet, contact: Illinois Finance Authority, 427 E. Monroe Street, Suite 202, Springfield,

IL 62701; Tele: 217/557-8265.

INSTRUCTIONS: LW/DOC-5, Preliminary Relocation Estimate

Relocation is defined as the displacement of any individuals, families, businesses, farm operations, not-for-profit organizations, and/or personal property, thereof, resulting from the non-voluntary acquisition of land for public use. If the project will involve relocation, it is mandatory that the questions on form DOC-5 be completed with sufficient detail to fully explain the scope and preliminary plans of the local agency.

If the project will not involve any relocation, simply insert "N/A" on the appropriate lines and submit. (PLEASE READ THE FOLLOWING REGARDING PROJECT RELOCATION ASSISTANCE REQUIREMENTS).

Background Information

The federal Uniform Relocation Assistance & Real Property Acquisition Policies Act of 1970 (PL 91-646, 49 CFR 24)), was enacted by Congress and signed by the President on January 2, 1971. The State of Illinois passed enabling legislation on September 17, 1971, entitled the Displaced Persons Relocation Act (310 ILCS 40 et.seq.).

The federal Act is divided into three parts - Title I, Title II and Title III. Title I, includes definitions of terms. Title II, provides for relocation assistance and payments. Title III, establishes real property acquisition policies.

Title II is the part that outlines a uniform policy for the fair and equitable treatment of persons displaced as a result of land acquisition through state and/or federally-assisted programs. **Provisions of Title II are not applicable if the proposed project land acquisition is considered a "Voluntary Transaction"**; meaning the landowner freely offered the property for sale and the project sponsor (government agency) will not acquire the property in the event negotiations fail to result in an amicable purchase agreement (ie., eminent domain will not be pursued).

Title II establishes various benefits to be provided displaced individuals, families, businesses, farm operations, not-for-profit organizations, and/or personal property, thereof as a result of state and/or federally assisted land acquisition. These benefits include: moving and related expenses; replacement housing for homeowners; replacement housing for tenants; and most importantly, relocation advisory assistance and information services for all displaces.

All public agencies utilizing state and/or federal funds for the non-voluntary acquisition of land are required by the Act to provide a relocation advisory assistance program whenever the project requires the displacement of any individuals, families, businesses, farm operations, not-for-profit organizations and/or personal property, thereof. The program shall include, but is not limited to, the following services:

- 1. Determination of displaces' need(s) for relocation assistance. If displacement involves personal property only, an itemized inventory of property to be moved is required;
- 2. Current and continuing information regarding adequate replacement sites;
- 3. Assurance that, prior to displacement, adequate replacement dwelling units will be available for all displaced individuals and families which are within their financial means;
- 4. Assisting displaced businesses, farm operations, or not-for-profit organizations in obtaining and becoming established in a suitable replacement location;
- 5. Supplying information concerning State or federal agencies offering programs that would be of assistance to displaced persons;
- 6. Providing other advisory services to displaced persons in order to minimize their hardships in adjusting to a new location.

The Relocation Program Must be Initiated Prior to Acquisition

The Relocation Program must be structured in an orderly and logical sequence of reports, assurances and activities that are required and/or desired on each project where a displacement may occur, beginning with conceptual planning and ending with the relocation of the last person or business on the project. The ramifications of the relocation function must receive major considerations throughout implementation of the project.

Responsibility Assigned on Project Basis

Each LWCF project, where qualifying displacement will occur, must have assigned to it one or more individuals whose primary responsibility is to provide relocation assistance to the affected parties. The local project sponsor may contract with any qualified individual, firm, association or corporation for services in connection with the administration and implementation of relocation assistance programs. The local project sponsor shall provide adequate assurance to the DNR at the time of final project billing that appropriate relocation assistance was provided in accordance with PL 91-646 and/or the State Displaced Persons Relocation Act for any qualifying LWCF acquisition.

If there are any questions regarding the necessity for relocation, please contact the DNR, Division of Grant Administration staff for assistance (Tele: 217/782-7481).

INSTRUCTIONS: LW/DOC-6, Assurance of Compliance

- 1. Enter name of local government agency sponsoring the proposed project.
- 2. Enter title of proposed project.
- 7. The document must have a handwritten signature by the local agency's chief elected official.

INSTRUCTIONS: FORM DI-1954 Certification Regarding Federal Debarment

1. Self-Explanatory.

The document **must** have a handwritten signature by the local agency's chief elected official.

INSTRUCTIONS: Attachment A-1 Narrative Statement

- 1. Enter name of local government agency sponsoring the proposed project.
- 2. Enter title of proposed project.

** Please note, whether completing this form on-line or by hard copy, you may <u>not</u> enter "see attached" and then attach an additional page with text. You should follow the outline below. Any deviation from this outline will be considered a deficiency when the application is received and the form will have to be resubmitted.

- 3. The Narrative Statement should address the following considerations:
 - A. <u>Objectives and Need for Assistance</u>. Present a clear and concise description of the project. State its primary objectives and explain the need for assistance. Any relevant data based on planning studies should be included or footnoted. If development includes rehabilitation of existing facilities, indicate the age of each.
 - B. Results / Benefits Expected. Explain the results/benefits to be derived (how the public will benefit). Indicate who will use the facility and how it will be used. The "service area" (neighborhood or community) most directly served by the project should be discussed in terms of: social/economic make-up; population density; and whether the area is newly emergent or established. If the project is located in an area having more than 50% minority population this should be specifically noted and documented by census data. (Minorities are defined as non-whites and persons of Hispanic origin.)
 - C. <u>Approach.</u> Outline the plan of action for accomplishing the proposed project and how it will be financed. Prepare an acquisition schedule for each parcel included in the project area. Also, provide a future development schedule for the site once it is acquired.
 - D. <u>Geographic Location.</u> Provide a brief description of the geographic location of the project (do not use legal description). Also, provide a map to indicate this location and the area it will serve. If applicable, plot competing facilities on the same map.
 - E. <u>Previous Assistance.</u> Indicate any previous project assistance from LWCF, OSLA/OSLAD or other state/federal grants that affect this project. List project number(s), project title(s) and grant amount(s). If no previous assistance has been received, enter: No Previous Assistance.

INSTRUCTIONS: Attachment A-2 Location Map

1. Type in upper right corner of illustration:

Applicant (Sponsor) Legal Name Project Title Project Site Street Address

2. Submit a highway, street or county map (such as MapQuest or Google Maps) of the area which clearly delineates the project location and boundaries. This map will be used by IDNR staff to locate the project area. Please ensure the street/road names on the map are legible and provide directions with an address to the site.

INSTRUCTIONS: Attachment A-3, Site Development Plan

1. Type in upper right corner of illustration:

Attachment A-3 Development Plan Applicant (Sponsor) Legal Name Project Title

- 2. Submit a development plan in color (should be 8 ½" x 11") which indicates the following:
 - A. All **proposed** development in the scope of the project.
 - B. **Existing** facilities at the site to be retained.
 - C. **Future** development at the site, including any indoor buildings (senior centers, community centers, indoor water parks, etc.).
 - D. Show a distinction between existing, proposed and future development at the site.
 - E. Graphic scale and north arrow.
- 3. If the primary project use will be a natural area or retention of natural features, a detailed narrative noting the ways in which the public will be assured of outdoor recreation opportunities must be prepared (i.e. interpretive programs, hiking-bicycle trails, etc.) Also, a site plan is required noting all proposed access and parking areas, if any.

NOTE: The development plan submitted with the application is the "plan of record" for the project and considered a static document. Design it carefully. All proposed project development must be completed or grant program compliance violations and/or grant disqualification may occur. The IDNR must be contacted if there is any change in the development plan.

INSTRUCTIONS: Attachment A-4, Premise Plat Map

1. Type in upper right corner of map:

Attachment A-4 Premise Plat Map Applicant (Sponsor) Legal Name Project Title

- 2. Submit a plat map (should be 8 ½" x 11") that indicates the following:
 - A. Exterior boundaries and dimension of <u>each</u> parcel to be acquired or developed.
 - B. Adjacent land uses, both public and private, roads, streets, highways, etc.
 - C. All utility lines (capacity noted), easements, and rights-of-way. (Refer to title policy to ensure all easements are shown.) If necessary, attach a separate sheet explaining, in detail, the types and duration of easements, and mineral rights if not owned by the local agency.
 - D. All existing structures as coded on DOC-2.
 - E. A graphic scale and a north arrow.
- 3. Number each parcel with the corresponding numbers (PIN) assigned on DOC-2 <u>and</u> indicate approximate acreage under each parcel number.

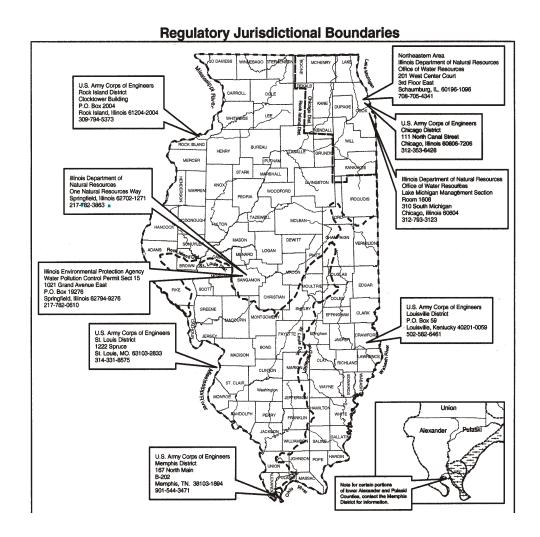
INSTRUCTIONS: Attachment A-5, Environmental Assessment Statement

1. Complete for the project the "Environmental Assessment Statement" (EAS) form located in Section VI as instructed on the form. <u>ACQUISITION PROJECTS</u> are to complete the EAS addressing the impact of the acquisition and planned, future development of the site. Acquisition projects that are funded through the federal LWCF program <u>may</u> be required to complete a formal Environmental Assessment Study.

The following should be typed in the upper right-hand corner of any pages attached to the EAS (e.g. 1 page site description, added comment pages, etc.):

Attachment A-5 Environmental Assessment Statement (Local agency's name) (Project Title)

- 2. If the project involves any alteration of water resources (lake, stream, drainage way, wetlands, etc.) such as dredging, filling, channel improvements, impoundments, bridges, etc., both the U.S. Army Corps of Engineers (COE) and Illinois DNR, Division of Water Resources must be contacted to determine whether a permit is required (see map below for appropriate jurisdiction and offices). A copy of the permit(s) or letter(s) stating a permit is not required, should accompany the project application to DNR Grants Division.
- 3. The CERP form must include the property street address under Project Location.



INSTRUCTIONS: Attachment A-6 Commitment for Title Insurance, Deed or Lease Agreement

Acquisition Projects - Attach a copy of the Commitment for Title Insurance for each parcel to be acquired. Be advised, however, that Title Insurance is required at the completion of an approved acquisition project.

NOTE: For projects involving acquisition of property for existing park expansion, the local project sponsor must provide adequate proof of ownership (copy of deed, etc.) for the existing park site. (see "Development Projects" below for required documentation)

NOTE: An Attorney's Opinion of Title may be submitted in lieu of the deed(s) if such documentation is voluminous AND the opinion lists and describes any easements, rights-of-way, liens or other encumbrances on the property.

NOTE: If project has multiple parcels, code each parcel to correspond with the respective Deed, Title Commitment, Lease, etc.

INSTRUCTIONS: Attachment A-7, Flood Map

Attach a copy of the FEMA Flood Map with the project boundaries delineated.

Contact the Flood Map Distribution Center, FEMA, 6730 Santa Barbara Court, Elkridge, Maryland 21075, (800/358-9616), to request a copy of the map. Cost of a map is \$4 plus shipping costs.

Web site address for the FEMA map center is http://msc.fema.gov.

INSTRUCTIONS: Attachment A-8, Project Justification by Local Plan

Please reference and submit **appropriate pages**, as well as the front cover/title page from a local Outdoor Recreation/Open Space Plan, Community Comprehensive Plan, Capital Development Plan, etc. that shows the proposed project is justified and consistent with priorities outlined in such plan(s). Be sure the date of the plan(s) is indicated on the material submitted. **DO NOT SUBMIT THE ENTIRE PLAN(S).**

If a public hearing/meeting was held to solicit public input, submit a copy of the advertisement notice, signin sheet(s), and any relevant minutes or notes. This also pertains to a regular board meeting that listed the project proposal as a discussion item before or after the regular board's agenda.

Also, provide documentation from the plan(s) or other sources that describes or verifies the level of public input/involvement in the preparation of the plan(s) AND/OR the application project proposal.

NOTE: If local applicant has adopted a specific recreation acreage standard or goal, please submit appropriate reference from planning document(s) indicating the adopted standard or goal. (See page 17 of this manual for reference on how supply of existing open space & park acreage is used by the DNR in the project evaluation process.

INSTRUCTIONS: Attachment A-9, Appraiser Qualifications

Provide the credentials/qualifications of at least two independent fee appraisers for review and approval by the IDNR.

The credentials must include, at a minimum, a history of the individual appraiser's education, **state license number** (#553 **preferred**) and experience in appraisal work including a listing of the appraiser's clientele.

IDNR approval on local appraisers must be obtained for each LWCF project in the manner described above, even though similar approval may have been received on previous projects.

	LWCF APPLICATION FORMS
NOTE:	All Applications must be electronically submitted per prior instructions to <u>DNR.RecGrantApps@illinois.gov</u>
	40

LWCF Grant Application Checklist

The following documents comprise the required local application documents for LWCF grant consideration by the IDNR. Application forms are provided in Section VI of this Manual. Instructions for completing an LWCF application are included on the following pages.

Completed LWCF Grant Application Checklist				
Letter of Transmittal				
GATA Uniform Application for State Grant Assistance				
GATA Budget Template	(only required pages)			
Form LW/DOC-1	General Project Information			
Form LW/DOC-2 & LW/DOC-2a	Acquisition Data & Budget Narrative & Cost Analysis			
Form LW /DOC-3	Resolution of Authorization			
Form LW /DOC-4	Development Data			
Form LW /DOC-5	Preliminary Relocation Plan			
Form LW /DOC-6	Assurance of Compliance			
Form DI 1954	Certification Regarding Federal Debarment			
Attachment A-1	Narrative Statement			
Attachment A-2	Location Map			
Attachment A-3	Site Development Map			
Attachment A-4	Site Premise Plat Map			
Attachment A-5	Environmental Assessment Statement			
Attachment A-6	Commitment for Title Insurance, Deed, or Lease Agreement			
Attachment A-7	Copy of FEMA Flood map for Project Area			
Attachment A-8	Local Master Plan Excerpts (Evidence of Public Input)			
Attachment A-9	Appraiser Qualifications (Acquisition Projects Only)			

Letter of Transmittal

NOTE: This information must be transferred to the Applicant Community's Official Letterhead Date Illinois Department of Natural Resources Office of Grant Management and Assistance Recreational Grants Unit One Natural Resources Way Springfield, Illinois 62702 Dear Sir/Madam: The (name of local government) is submitting an application for an acquisition grant under the Land and Water Conservation Fund program The grant request is in the amount of \$_____ to be used to acquire the property as described in the attached application. Additional funds in the amount of (amount of funds) to be used for the completion of the project will come from ___(source of funds)_ I certify that this application meets the eligibility thresholds as outlined in the Notice of Funding Opportunity and Land and Water Conservation Manual. Very truly yours,

(Signature of Chief Elected Official or Executive with title)

Uniform Grant Application here. The Uniform Grant Application can be found on our website at:

 $\underline{https://www2.illinois.gov/dnr/grants/Pages/OpenSpaceLandsAquisitionDevelopment-Grant.aspx}$

(This is a placeholder page only)

GATA Capital Budget here.

The GATA Capital Budget can be found on our website at:

https://www2.illinois.gov/dnr/grants/Pages/OpenSpaceLandsAquisitionDevelopment-Grant.aspx

(This is a placeholder page only)

Grant LWCF Program General Project Data

Form LW/DOC-1

(Page 1 of 2)

1.	Project Title	:		
2.	Applicant (S	ponsor) Legal Name:		
2	Name: Title: Address: City, State, Zip Phone #: Email Address	:	Name: Title: Addres City, St Phone Email A	ess: State, Zip: Le #: I Address:
3.	IL Senate Di U.S. Congre	ssional District #	1.	IL House District #
4.	County Loca	ation:	Towns	aship Location:
5.	Population i	n Applicant's Jurisdiction:		
6.	Current "Eq	ualized Assessed Valuation" Total fo	r Local	al Sponsor Jurisdiction: \$
7.	Applicant's	Annual Operating Budget: \$_		
8.		cription of the Proposed Project: (USE cate size/acreage of project site)	ALLOCAT	ATED SPACE ONLY, DO NOT ATTACH ADDITIONAL SHEETS)
	9.	(ACQUISITION PROJECT)		(estimated costs)
		Acquisition Costs	\$	
		Relocation Costs	\$	
		Archaeological Survey Costs	\$ <u> </u>	
		TOTAL ACQ. COSTS	\$ <u> </u>	
		Grant Amt. Requested (50%) (\$750,000 maximum) * (round to nearest hundred)	\$ <u> </u>	

LWCF Grant Program General Project Data

Form LW/DOC-1

(Page 2 o 2)

10.	Source(s) of Local Matching	_	Funds erendum Bonds	
			leen Donda (data)	
			s (specify)	
		Other (sp		
	nstructions on page 28 before completing)			
11a.	Total Public Park / Open Sp Within Applicants Jurisdicti	O	11b. Amount of Public Pa Acreage Shown in 14 and/or Leased by Ap	a That is Owned
		* acres	acres owned	acres leased
governi	E: Attach legible map showing location of ment's park sites within your boundary. For one type classification park.			
12.	If Applicable, Indicate Spec Open Space / Park Acres pe			
	* Must submit page(s) from local pl	an or ordinance to substantiat		res/1,000 Population *
13.		anned for development IN TH	IE PROPOSED PROJECT (see listing se within the jurisdictional boundaries	
		(existing # w/in jurisdiction)	•	(existing # w/in jurisdiction)
CAME	PING & PICNIC FACILITIES		TRAILS (# of miles to nearest 1/10 mi.)	
	Picnic Shelters Tent Camp Sites (primitive)		Hiking/walking/multi-use Nature interpretive	
	Trailer/Camper Sites		-	
SPOR'	<u> IS FIELDS & PLAY AREAS</u>		WATER FACILITIES Spraygrounds	
<u> </u>	Baseball Fields		Swimming Pool	
	Softball Fields		Swimming Beach	
	Soccer Fields		(Linear Feet of	Waterfront)
	Football Fields Lacrosse or Cricket Fields		Boat Launch Ramps Fishing Piers	
	Tennis Courts		rishing riers	
	Pickle ball Courts		WINTER RECREATION FACILITES	<u>S</u>
	Basketball Courts		Ice Rink	
	Volleyball Courts		Other:	
	Running Track Playgrounds		<u>OTHER</u>	
	In-line Skating Rinks/Courts		Dog Parks	
	Skate Parks		Fitness Stations (#)	
			Amphitheater/Bandshell	
GOLF	COURSES (# of holes) Frisbee Golf		INTERPRETIVE CENTERS	
14.	List any Other State of Fede (N/A if None)	eral Grant Funds Invol	ved in the Proposed Project, P	revious or Anticipated:

LWCF Grant Program Acquisition Data

Form LW/DOC-2

1.	Applicant (S ₁	onsor) Legal Name:			
2.	Project Title:					
3.	Summary of Existing Site Improvements (see instructions on page 31 for details) If None, Check Here:					ails)
4.	Acquisition S	chedu	le:			
	CODE *		PARCEL#	ACREAGE	ESTIMATED LAND COST	RELOCATION COSTS
	Δ	λ Anticir	TOTALS nate Negotiated Purchase	B) Possible Condemna	tion C) Donation	
	* CODE		g seller)	(may be unwilling s		note)
5.	Acquisition S					YES NO
	A.	All	or part of the project si (If yes, submit	te is in Condemnation copy of petition to co		
	B. All or part of the project site is cover in a Purchase Contract (If yes, submit copy of contract					
	C. All or part of the project site is covered in an Option Agreement (If yes, submit copy of Option)					
	D. All or part of the project site is covered in a Lease Agreement (If yes, attach copy of lease)					
	E.	othe	or part of the project si r than those noted abo equire the property (If	ve that commits local	project sponsor	
			l Positioning System) rk entrance.	Coordinates for the si	ite. Ideally, the reading	should be taken
	1 1			Latitu	de	Longitude
	GPS Coordina	ites (D	eg./Min./Sec./Dir.)			

LWCF Grant Program Acquisition Data Budget Narrative and Cost Analysis

Form LW/DOC-2a

1. Applicant (Sponsor) Legal Name:						
2. Project Title:						
3. Acquisition Cost Analysis:						
Parcel Identification #	Acreage	Estimated FMV of Parcel	Estimated Value of Existing Non- Recreation Property Improvements (if applicable)*	Estimated Relocation Costs (if applicable)	Total Estimated Grant Eligible Purchase Price	
Other Acquisition Expe (include overmatching		Description			Estimated Costs	
		LWCF Cost Share				
				intee Cost Share		
			Total A	cquisition Costs		
4. Project Cost Narrat	tive: (Refer t	o manual for instru	ctions – backup to y	our costs must be	provided.)	

LWCF Grant Program Resolution of Authorization

Form LW/DOC-3

Applicant (Sponsor) Legal Name:	
Project Title:	
sufficient funds necessary (includes cash and value of dor timeframes specified herein for project execution, and that fa proceed with the project because of insufficient funds or char	Sponsor) hereby certifies and acknowledges that it has the nated land) to complete the pending LWCF project within the illure to adhere to the specified project timeframe or failure to nge in local recreation priorities is sufficient cause for project the local project sponsor for subsequent Illinois DNR outdoor prosecutive grant cycles following project termination.
Acquisition and Development Projects	
timeframe is as specified in the project agreement	leted within the timeframe established. The LWCF nt. The last reimbursement request must be submitted o do so will result in the Project Sponsor forfeiting all further payment obligations on the grant.
terms, conditions and regulations of 1) the federal Land & Wat as applicable, 2) the federal Uniform Relocation Assistance & as applicable, 3) the Illinois Human Rights Act (775 ILCS 5/1 352), 5) the Age Discrimination Act of 1975 (P.L. 94-135), 6 the Americans with Disabilities Act of 1990 (PL 101-336); and keep the facilities open to the general public during reasonal operations, and obtain from the Illinois DNR written approval of the project site prior to initiating such change or conversion a covenant restriction on the project property deed at the time of public outdoor recreation purposes in accordance with the	further acknowledges and certifies that it will comply with all ther Conservation Fund (LWCF) program (17 IL Adm. Code 3030), Real Property Acquisition Policies Act of 1970 (P.L. 91-646) and, 101 et.seq.), 4) Title VI of the Civil Rights Act of 1964, (P.L. 83-1) the Civil Rights Restoration Act of 1988, (P.L. 100-259) and 7) divil maintain the project area in an attractive and safe condition, ble hours consistent with the type of facility, cease any farming for any change or conversion of approved outdoor recreation use; and for property acquired with LWCF assistance, agree to place of recording that stipulates the property must be used, in perpetuity, a LWCF programs and cannot be sold or exchanged, in whole or and that development at the site will commence within 3 years. (Sponsor) certifies to the best of its application is true and correct.
and wiedge that the information provided within the ditabled to	ppreduon is true und correct.
This Resolution of Authorization has been duly discussed and	
on the day of (month),	(year)
	Name (printed / typed)
Attested by:	Signature
Date:	Title
	riue

LWCF Grant Program Development Data

Form LW/DOC-4

1.	Applicant (Sponsor) Legal Name:		
2.	Project Title:		
3.	DEVELOPMENT PROJECT COMPONENT	4. ESTIMATED COSTS	
Pot	ential Archaeological Survey		
	TOTAL ESTIMATED COS	ST:	

NOTE: Donated labor and material are not eligible for reimbursement.

- **5.** Projects approved for funding may require the completion of an archaeological reconnaissance survey on the project site. Estimated cost for such a survey may be included in the project budget.
- **6.** Provide a quarterly expenditure schedule for the grant funds to the best of your knowledge or ability. Use quarterly time increments. Example: Year 1, Quarter 1 = \$10K (engineering fees). The project sponsor is not bound to this schedule and revisions can be made during the course of the project as necessary.

LWCF Grant Program Preliminary Relocation Estimate Form LW/DOC-5

1.	Applicant (Sponsor) Legal Name:	
2.	Project Title:	
3.	Neighborhood Description: (Comment on the characteristics of and the means of liver displaced. Comment on property values and type or kinds of improvements.) Attach address.	
4.	Approximate Number of Individuals to be Displaced:	
7.	representation of individuals to be Displaced.	
5.	Approximate Number of Families to be Displaced:	
6.	Approximate Number of Businesses to be Displaced:	
7.	Approximate Number of Farm Operations to be Displaced:	
8.	Approximate Number of Non-Profit Organizations to be Displaced:	

LWCF Grant Program Assurance of Compliance Form LW/DOC-6

Applicant (Sponsor) Legal Name:			
Project Title:			
	(hereinafter called "Applicant-Recipient"), HEREBY		
Rehabilitation Act of 1973 (P.L. 93-112) as amended, the Rights Restoration Act of 1988 (P.L. 100-259) and the A all requirements imposed by or pursuant to the U.S. D pursuant to these laws, to the end that no person in the Uniorigin, sex, age, or disability, be excluded from participat to discrimination under any program or activity for which	ivil Rights Act of 1964 (P.L. 88-352), Section 504 of the e Age Discrimination Act of 1975 (P.L. 94-135), the Civil americans with Disabilities Act of 1990 (PL 101-336), and repartment of the Interior Regulation (43 CFR 17) issued ted States shall, on the ground of race, color, creed, national ion in, be denied the benefits of, or be otherwise subjected the Applicant-Recipient receives financial assistance from VES ASSURANCE THAT IT will immediately take any		
f any real property or structure thereon is provided or improved with the aid of Federal financial assistance extended to the Applicant-Recipient by the U.S. Department of the Interior, this assurance obligates the Applicant-Recipient, or in the case of any transfer of such property, any transferee for the period during which the real property or structure is used for a purpose involving the provision of similar services or benefits. If any personal property is so provided, this assurance obligates the Applicant-Recipient for the period during which it retains ownership or possession of the property. In all other cases, this assurance obligates the Applicant-Recipient for the period during which the Federal inancial assistance is extended to it by the U.S. Department of the Interior.			
contracts, property discounts or other Federal financial a Recipient by the bureau or office, including installment Federal financial assistance which was approved before s that such Federal financial assistance will be extended in a assurance, and that the United States shall reserve the r assurance is binding on the Applicant-Recipient, its such	THIS ASSURANCE is given in consideration of and for the purpose of obtaining any and all Federal grants, loans, contracts, property discounts or other Federal financial assistance extended after the date hereof to the Applicant-Recipient by the bureau or office, including installment payments after such date on account of arrangements for Federal financial assistance which was approved before such date. The Applicant-Recipient recognizes and agrees that such Federal financial assistance will be extended in reliance on the representations and agreements made in this assurance, and that the United States shall reserve the right to seek judicial enforcement of this assurance. This assurance is binding on the Applicant-Recipient, its successors, transferees, and assignees, and the person whose signature appears below is authorized to sign this assurance on behalf of the Applicant-Recipient.		
-	(Applicant / Sponsor)		
	BY: President, Chairman of Board or Comparable authorized Official		
Date:	Applicant/Sponsor Mailing Address		
Date:	City, State, Zip Code		

U.S. DEPARTMENT OF THE INTERIOR

Certification Regarding Federal Debarment, Suspension, Ineligibility and Voluntary Exclusion

Local Agency Covered Transactions

This certification is required by the regulations implementing Executive Order 12549, Debarment and Suspension, 43 CFR Part 12, Section 12.510, Participants' responsibilities. The regulations were published as Part VI of the May 26, 1988 Federal Register (pages 19160-19211). For assistance in obtaining a copy of the regulations, contact the U.S. Department of the Interior, Acquisition and Assistance Division, Office of Acquisition and Property Management, 18th and C Streets, N.W., Washington D.C. 20240.

AS CHIEF ELECTED OFFICIAL of the below indicated Illinois local unit of government seeking LWCF financial assistance, I do hereby certify that:

- 1. The prospective local agency project sponsor (sub-recipient) certifies, by submission of this proposal, that neither it nor its principals are presently debarred, suspended, proposed for debarment, declared ineligible, or voluntarily excluded from participation in this transaction by any Federal department or agency.
- 2. Where the prospective local agency project sponsor (sub-recipient) is unable to certify to any of the statements in this certification, such prospective participant shall attach an explanation to this proposal.

Local Project Sponsor
Name and Title of Authorized Representative
Signature
Date

DI 1954

LWCF Grant Program Narrative Statement

Attachment A-1

Applicant (Sponsor) Legal Name:		
Project Title:		
		_

Instructions:

Describe, at a minimum, the overall concept of the project, project funding, agencies involved, approach to implementation, project location, trail mileage to be provided through the project, need for the project, anticipated benefits and the proposed schedule of operation (daily and/or seasonal hours of operation) for the project facility. Be thorough and explicit, this narrative should completely describe the project and expected outcome.

LWCF Grant Program

Attachment A-2Site Location Map

Applicant (Sponsor) Legal Name:	
Project Title:	
Project Street Address:	

1. Submit a highway, street, county, or other map that will clearly locate your project in relation to nearby streets, highways, towns, and other important landmarks. Be sure to indicate north on the maps. Label it as Attachment A-2: Site Location Map and include the Applicant (Sponsor) Legal Name and Project Title.

Example: Location Map (City)



Example: Location Map (Village)



2. Directions to project site: Provide directions to a logical project entry point to the project location.

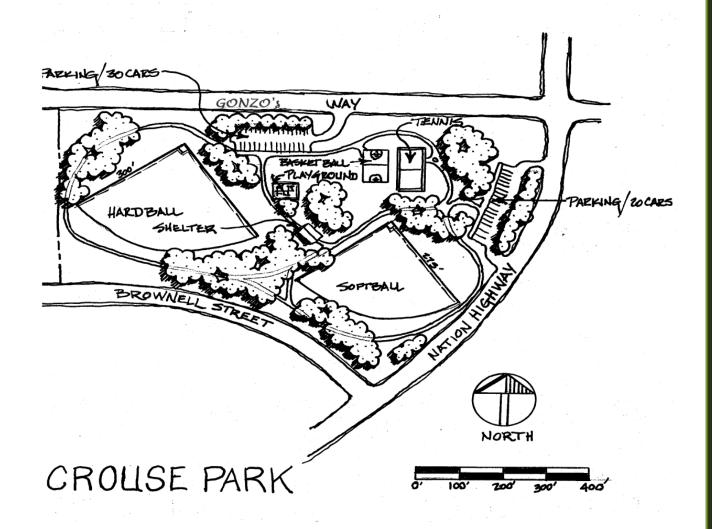
LWCF Grant Program

Attachment A-3 Site Development Plan

Applicant (Sponsor) Legal Name:	
Project Title:	

EXAMPLE

ATTACHMENT A-3 (Sponsor) (Project Title)



LWCF Grant Program

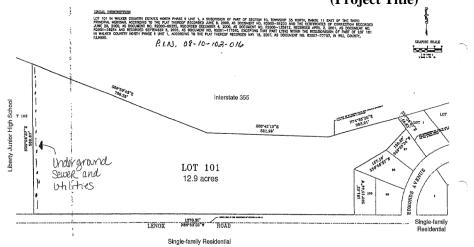
Attachment A-4 Premise Plat Map

Applicant (Sponsor) Legal Name:	
Project Title:	

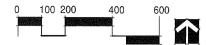
EXAMPLES

(EXAMPLE #1)

ATTACHMENT A-4 Premise Plat Map (Sponsor) (Project Title)







PLAT OF SURVEY

PLAT OF SURVEY

RECORDING TO PROPERTY SPECIES

ALL OF DUTIES 5 IN THE SUBSTITUTION OF THE SUBMITS OF SECTION SEA. TOWARD 5 SHORT, ANGEL 1 CATE OF ME FOR THE FOR SECTION SEA. TOWARD 5 SHORT, ANGEL 1 CATE OF ME FOR THE FOR SECTION SEA. TOWARD 1 SHORT AND THE SECTION SEA. TOWARD SECTION SEA SECTION SEA. TOWARD SECTION SEA SECTION SEA SECTION SEA SECTION SEA SEASON.

PURILE SECTION SEA SEA SECTION SEA SECTION SEA SEASON.

PURILE SECTION SEA SEA SECTION SEA SEASON.

PURILE SEASON.

PURI

Signature

NOTE: COMPARE ALL POINTS ON GROUND WITH THIS PLAT AND REPORT ANY DIFFERNCES TO THE SURVEYOR PRIOR TO CONSTRUCTION.

(Ple	ase Type or Print in Ink)	Environmental	Asses	sment	State	ment (I	EAS)
App	olicant (Sponsor) Legal Name:						
Proj	ject Title:						
Inst	ructions:						
1.	Attach to this EAS checklist a concise (no more than physical characteristics (pay particular attention to un						ize),
2.	For each of the following environmental and social far project will have a Beneficial (B), Neutral (N), or Ad temporary (during construction) and long-term impact	verse (A) impact or is No					posed
3.	For Adverse (A) impacts, explain in the Comment Se minimized by mitigation measures OR 2) is unavoidated					ner 1) it ca	an be
FAC	CTORS Key to (B) Beneficial impacts:	cial, (N) Neutral,	(A) Ad		App	Not licable)
Soci	o-Economic Factors						,
				· -	f Impac		
4	A diA T d TT (dit).		В	N	<u> </u>	NA	
1.	Adjacent Land Use (describe): Disruption of Neighborhood/Community Cohesion						
2.	Impact on churches, cemeteries, schools, healthcare f	noilities alderly housing					
3. 4.	Local economic/business impacts	actitues, elderry nousing					
4. 5.	Displacement / Relocation of residence(s) or business						
5. 6.	Local Tax Base (i.e., property tax loss)	,					
7.		:).					
8.	Land Use Change / Zoning (current zoning classificat						
0.	Agricultural Activities / Prime Farmland Convers	` '	L	1	1 17 1		. 1,
	(*) In compliance with the 1982 Illinois Farmland Preserva (IDOA), Bureau of Land Water Resources, State Fairgrounds, Sprilocated outside municipal corporate limits regardless of the land's location map (attachment A-2) with project boundary clearly delinuses identified on the map, 3) county soil survey map with the prowater Conservation District office), and 4) completed application project sponsor must be submitted to the IDNR as part of the project sponsor must be submitted to the IDNR as part of the project.	ngfield, IL 62794-9281 (tele: 2) current use. Application materieated, 2) project plat map (attacoject site boundary delineated (so Narrative Statement (Attachm	17/785-445 ial to be pro chment A-4 oil maps ca	8) regardinovided incl by with curr an be obtain	ng all land a udes "copie ent zoning ned from th	acquisition p es" of: 1) pro and adjacent e County So	rojects oject t land il &
	Project requires IDOA review.			_			
	Project does not require IDOA re	view.					
Physical Resource Factors			В	Type of N	f Impac A	et NA	
9.	Wildlife / Wildlife Habitat: Game Specie	S		11	11	1111	
· •	Non-Game S						
10.	Fisheries	r					
11.	Soils (erosion, removal, contamination)						
12.	Air Quality						
13.	Noise						
14.	Energy Usage						

(Please Type or Print in Ink)

Physical Resource Factors (cont.)

Environmental Assessment Statement (EAS)

Type of Impact

	Water Usage				
6.	Mineral Resources				
7.	Tree Removal				
8.	Surface Waters (lakes, streams, drainageways, etc.)				
9.	Groundwater				
0.	Floodplains (percent of project area within 100 year floodplain):				
1.	Wetlands (*)				
2.	Threatened and Endangered species (*)				
3.	Archaeological Resources and Historic Sites/Districts (*)				
	located at the end of this EAS report that must be completed (with the requested map attachments and photos, if applicable) and attached in duplicate (3 copies) to the EAS as part of the project application submitted to the DNR. As part of the cultural resource review, an on-site archaeological reconnaissance survey may be required to determine the existence and/or significance of such resources and potential impacts to them. The cost of such a survey is the responsibility of the local applicant and is eligible for grant assistance IF included in the application project budget. You will be notified if such a survey is required. PLEASE NOTE				
	that the survey, if required, <u>does not</u> need to be conducted until after IDNR grant approval.				
th				f Impac	
	that the survey, if required, does not need to be conducted until after IDNR grant approval. er Factors	B	Гуре of	f Impac	et NA
4.	that the survey, if required, does not need to be conducted until after IDNR grant approval. er Factors Public Roadway / Traffic / Public Transit / Railroad Impacts			_	
4. 5.	that the survey, if required, does not need to be conducted until after IDNR grant approval. er Factors Public Roadway / Traffic / Public Transit / Railroad Impacts Public Utilities / Transmission Facilities			_	
4. 5. 6.	er Factors Public Roadway / Traffic / Public Transit / Railroad Impacts Public Utilities / Transmission Facilities Visual Impacts			_	
4. 5. 6.	that the survey, if required, does not need to be conducted until after IDNR grant approval. er Factors Public Roadway / Traffic / Public Transit / Railroad Impacts Public Utilities / Transmission Facilities			_	
4.	er Factors Public Roadway / Traffic / Public Transit / Railroad Impacts Public Utilities / Transmission Facilities Visual Impacts Hazardous Waste / Materials			_	
4. 5. 6. 7.	er Factors Public Roadway / Traffic / Public Transit / Railroad Impacts Public Utilities / Transmission Facilities Visual Impacts	В		Á	

(Please Type or Print in Ink)

Environmental Assessment Statement (EAS)

COMMENT SECTION for "Adverse Impacts"

(Do not generalize or use vague/ambiguous terms in your comments.)

Describe each adverse impact in an objective and quantified manner and describe specifically HOW MITIGATION will be accomplished to minimize the adverse impact <u>OR</u> which impacts are unavoidable and cannot be positively addressed through mitigation measures. BE CONCISE.

Comment			
tional pages if necessary)			
OMIT DECINDEMENTS.			
	Yes	No	
	Yes	No	
	Yes	No	
NPDES Permit (US/IL EPA)	Yes	No	
ONSIBLE FOR PREPARING THIS DOCUMEN	Ι:		
& Title (printed or typed)	Aş	gency	
& Title (printed or typed)	Aş	gency	
<u> </u>		RMIT REQUIREMENTS: Section 10 Navigation permits (COE) Section 404 Permit (COE) Illinois Rivers, Lakes, & Streams Permit (IL DNR) Yes	RMIT REQUIREMENTS: Section 10 Navigation permits (COE) Section 404 Permit (COE) Illinois Rivers, Lakes, & Streams Permit (IL DNR) NPDES Permit (US/IL EPA) Yes No

Attach list (bibliography) of persons, agencies, references, etc. consulted in preparing this Environmental Assessment Statement

ILLINOIS DEPARTMENT OF NATURAL RESOURCES

E.A.S. - CERP FORM Due Date:

CULTURAL RESOURCES, ENDANGERED SPECIES & WETLANDS REVIEW REPORT

Project Sponsor:	Indicate Grant P	Indicate Grant Program Type				
Project Title/Site Name:	Bike Path	OLT				
Contact Person:	Boat Access	OSLAD X LWCF				
Address		Line Item	RTP			
Phone:	Date:	OHV	Snowmobile			
Email:						
	plication Resubmittal*	iously reviewed/considered by I	DNR)			
Has project proposal changed in scope or de If this is a development project was the prop		* *	Yes No No No			
Project Location: Street Address and City:		County:				
USGS Numeric Location Designation:	Township:	Range:	Section:			
Topographic maps may be obtained fro Illinois State Geological Society Champaign, IL (217) 244-2414	Size of Proson of the state of	oject Site: acres	be removed:			
Project Description: (Attach color photos o	f any existing buildings/struc	etures on project site, no more	e than 2 photos per page)			
DEPARTMENT USE ONLY Approved Cultural Resources T&E Species/NP/Natural Area/LWR	Approved w/ Restrictions	* Comments*	Grant Adm.			
Wetlands (Sec.404, see reverse side)						
	_	* see attached letter/co	omments			
OREP/RR&C/CERP Coordinator	Date	Signature indicated IDNR CE	RP sign-off for <u>ONLY</u> the project ubmittal. Any changes must be			
ordinator Continuator	Luic	resubmitted for review.				

OVERVIEW

Information contained on this form is used by Illinois DNR to evaluate compliance of the proposed project with three state laws protecting cultural resources, threatened and endangered species, and wetland resources. Results of the review will be indicated either on this signed form or an accompanying letter detailing anticipated impacts and compliance with state law.

Cultural Resource Review

Pursuant to Section 106 of the "National Historic Preservation Act of 1966" for federally assisted projects and the "Illinois State Agency Historic Resources Preservation Act" for state-assisted projects, ALL local agency grant projects must be reviewed for possible historic/cultural resource impacts. The Illinois DNR is responsible for ensuring compliance with these laws and will coordinate all necessary project reviews with the State Historic Preservation Office (SHPO). The historic value of buildings is determined in part by their age, architectural style, and building materials. These elements are to be considered in association with interior and exterior modifications proposed for the building, which may affect the structure's historic significance. Please include information on all of these elements within your project description. If impacts to historic resources are anticipated, the Project Sponsor is encouraged to consult with Illinois Department of Natural Resources as early in the planning process as possible. Contact person for IDNR is Dawn Cobb – 217-785-4992.

Threatened & Endangered Species Consultation

The Endangered Species Protection Act requires state and local units of government to consult with the IDNR to determine the impacts of their actions in regard to endangered and threatened species. This process affords valuable protection to the 500 species of plants and animals listed as endangered or threatened within the state of Illinois. If a state listed species is known to occur within the vicinity of the proposed action, additional information will be required. If a determination is made that a listed species will be adversely impacted, recommendations will be made as to how those impacts may be avoided or minimized. Threatened & Endangered Species consultation (sign-off) is valid for two (2) years. If project is not initiated within this time period, resubmittal is necessary.

Interagency Wetlands Policy Act of 1989

A wetland is defined as land that has a predominance of hydric soils and is inundated or saturated by surface or groundwater at a frequency and duration sufficient to support, and that under normal circumstances does support, a prevalence of hydrophytic vegetation.

The Interagency Wetlands Policy Act (IWPA) of 1989 directs state agencies to preserve wetlands as a priority action. The provisions of the Act apply to all state and state supported actions including grants and other financial assistance provided by IDNR to local units of government, private organizations or individuals.

The Act requires that all practicable alternatives be evaluated to *avoid* adverse wetland impacts. When avoidance is not possible then alternatives to *minimize* the adverse wetland impact are to be considered. If adverse wetland impacts are still unavoidable, then *compensation* is required.

Wetland Compensation Plan

When unavoidable impacts to wetlands are evident, a wetland compensation plan must be developed and implemented that adequately compensates for the adverse impact. This is best accomplished by hiring a qualified firm to evaluate the wetland and associated impact. The IDNR will review the wetland compensation plan and determine compliance with the Act.

The Act required compensation for reductions in the size or functional capability of the wetland. Interim requirements of the Act require a compensation ratio of 1.5 units of compensation per 1.0 unit of impact. Replacement of the wetland type is required (emergent wetland for emergent wetland, etc.) in a similar location in the landscape (flood plain, pothole, etc.). The compensation site should be located as near to the impacted wetland as practicable. It is preferable that the compensation site have hydric soils. The hydrology of the compensation site should closely resemble that of the affected wetland.

The wetland compensation plan should be completed either prior to or concurrently with the project. The project sponsor is required to certify that the compensation plan was successfully completed and annually monitor the success of the compensation wetland for at least three years.

Relationship of Section 404 of the Clean Water Act

The IWPA has many provisions similar to the Section 404 program. However, there are several differences. Section 404 regulates the placement of dredged and fill material into waters of the U.S., of which wetlands are a subset. The IWPA regulates any action that would adversely impact a wetland. Compliance with either law does not ensure compliance with the other. Separate applications need to be submitted to IDNR and Army Corps of Engineers.