

ILLINOIS DEPARTMENT OF NATURAL RESOURCES

Office of Oil and Gas Resource Management One Natural Resources Way Springfield, Illinois 62702-1271



HIGH VOLUME HORIZONTAL HYDRAULIC FRACTURING PERMIT APPLICATION HVHHF-10

References to "1-xx" or "§1-xx" are to the Hydraulic Fracturing Regulatory Act., 225 ILCS 732/1-1 et seq. References to "240.xxx" and "245.xxx" are to 62 III. Admin. Code 240 and 245, respectively.

Attachment: WellSiteSetbackPlan
Please save attachment and use the file name above

REC	ell Site Setback Plan §1-35(b)(3); 245.210(a)(3), 245.210(a)(7), 245.400. (NOTE: PLAT MAP QUIRED) Distances must be measured horizontally from the nearest edge of the well site. (a) he site at least 500' from any residence or place of worship? YES NO
	If "no," attach a signed, dated, and notarized copy of all agreements with the adjoining landowner(s).
(b)	Is the site at least 500' from the property line of any school, hospital, or licensed nursing home facility? YES NO
	If "no," explain:
	Is the site at least 500' from the surface location of any water well or developed spring used for
	human or domestic animal consumption? YES NO
	If "no," attach a signed, dated, and notarized copy of all agreements with the adjoining
	landowner(s).
(c)	Is the site at least 300' from the center of all perennial streams and the ordinary high water
	mark of any river, natural or artificial lake, pond, or reservoir? YES NO
	If "no," explain:
	If you claim that a water source in question is wholly contained within the property of a
	landowner who expressly waives the setback requirements, attach a signed, dated and
	notarized a copy of the agreement with that landowner and describe the water source:
(d)	Is the site at least 750 feet from any nature preserve or site on the Register of Land and Water
	Reserves? YES NO If "no," identify all such preserves or sites:
(e)	Is the site at least 1,500 feet from all surface water or groundwater intakes of a public water
	supply? YES NO
	If "no," identify the intake(s):
(†)	Please attach to this application a scaled plat map, indicating the scale, and showing
	1) the proposed unit, including the unit boundaries and the location of the proposed well
	site, well pad, and well;
	2) the access road;
	3) any other operating facilities;
	4) all the features described in Section 245.400(a) of the Rules and/or §1-35(b)(3) of the
	Act, providing the distance in feet from the surface location of the well site; and

- 5) all known previous well bores within 750 feet of any part of the horizontal well bore that penetrated within 400 vertical feet of the formation that will be stimulated. If any such well bores are present, include for each well bore the well name, location and permit number.
- (g) Please provide an overhead sketch of the well site layout. Each square represents _____ feet. Include any significant structures such as those identified above, and the containment systems described in the containment plan for this site.

Please state how the size of the well site is sufficient to conduct all aspects of HVHHF operations within its boundaries.

The total well site boundaries including the well pad, pits and freshwater pit is approximately 10.73 acres. The well pad and pits' area is approximately 2.3 acres. The fresh water pit on the will site is approximately 1.47 acres. The total will site is approximately 6.96 acres more than the footprint of the well pad, pits and freshwater pit.

The production facility is 150' by 250' or .86 acres. An area of this size will be able to accommodate the following surface equipment, which will be sufficient for the anticipated production volumes.

- 4 12' X 15' Steel Stock Tanks
- 4 12' X 15' Fiberglass Water Tanks
- 1 6' X 15' Free Water Knockout
- 1 30" X 10' Vertical Separator
- 1 24" X 10' Vertical Separator
- 1 6' X 20' Heater Treater



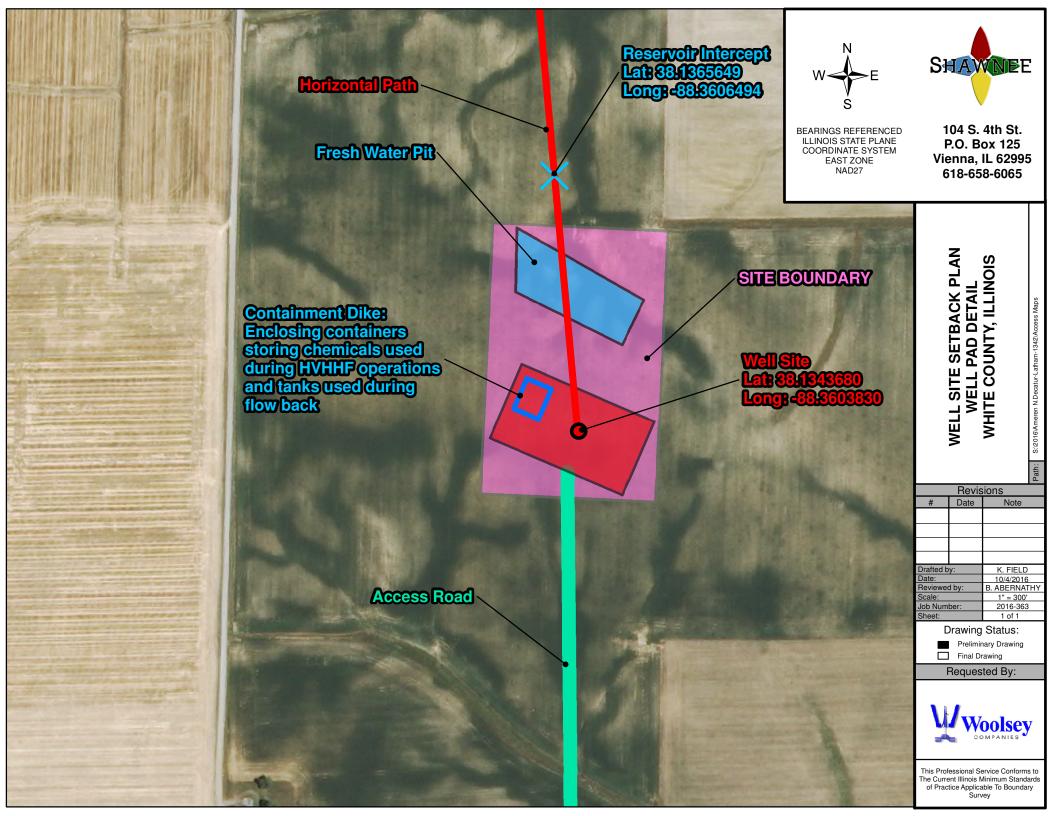
WOOLSEY OPERATING COMPANY, LLC

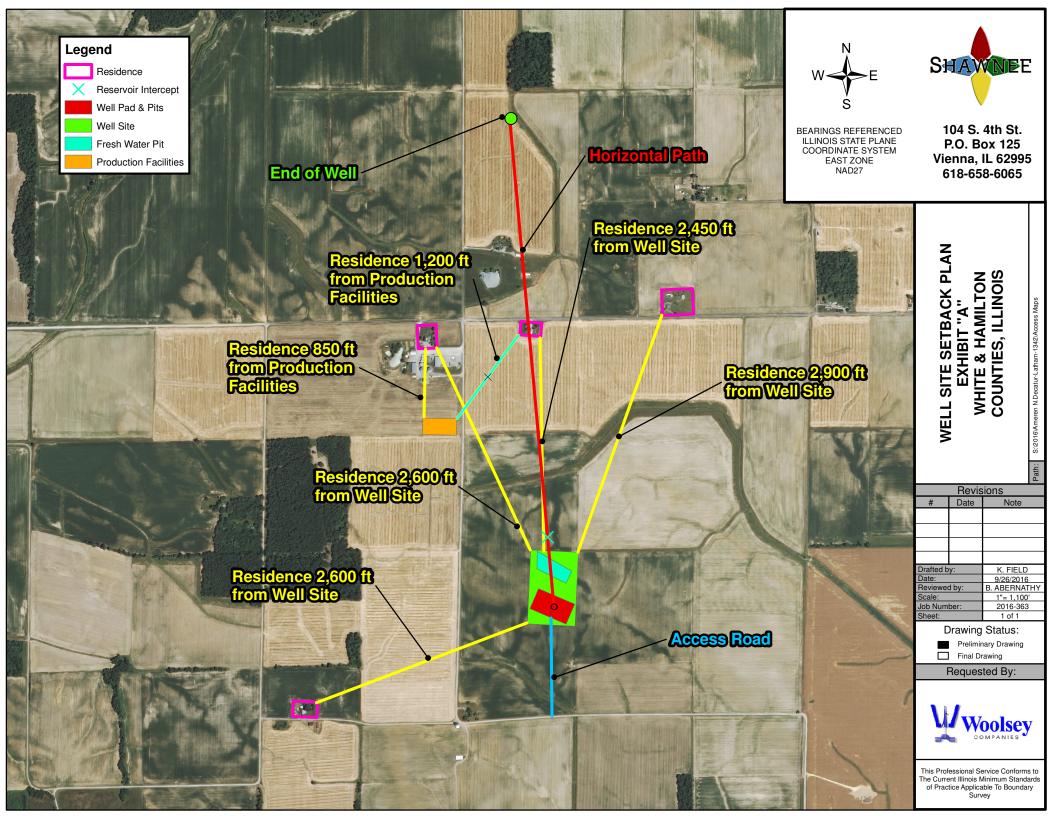
125 NORTH MARKET, SUITE 1000, WICHITA, KANSAS 67202-1775 (316) -267-4379 FAX (316) 267-4383

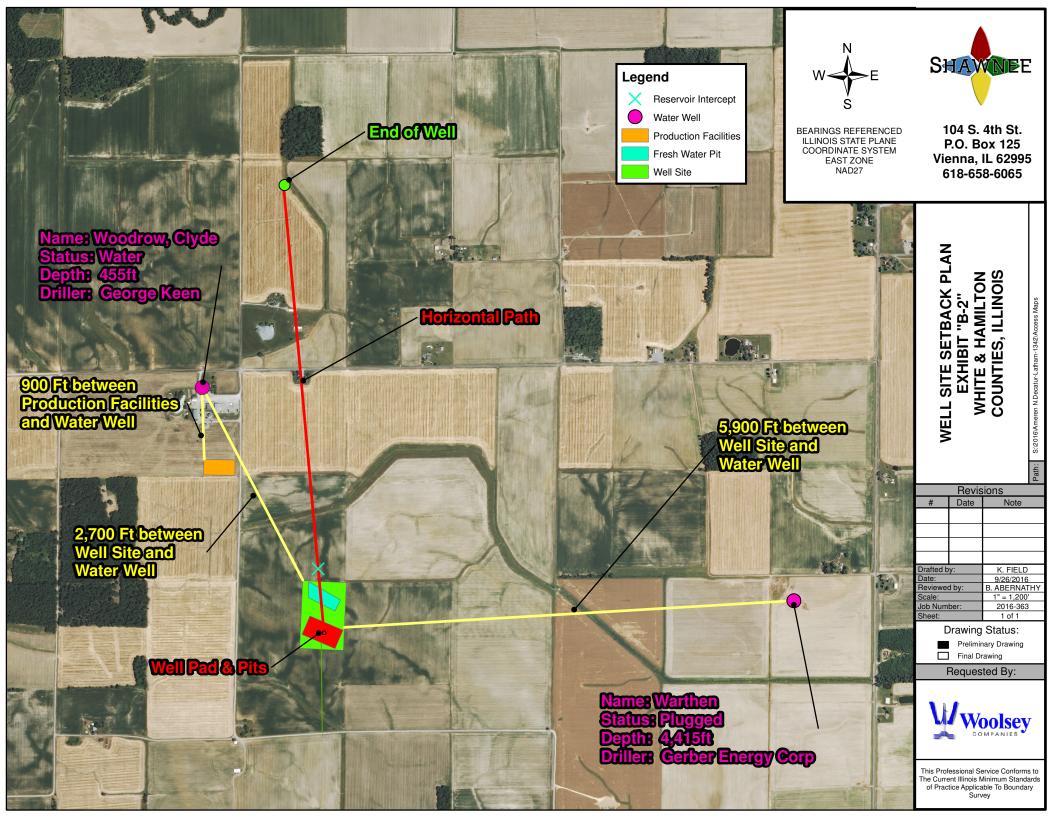
Woolsey Operating Company, LLC Woodrow #1H-310408-193 White County, Illinois High Volume Horizontal Hydraulic Fracturing Permit Application HVHHF-10: Well Site Setback Plan

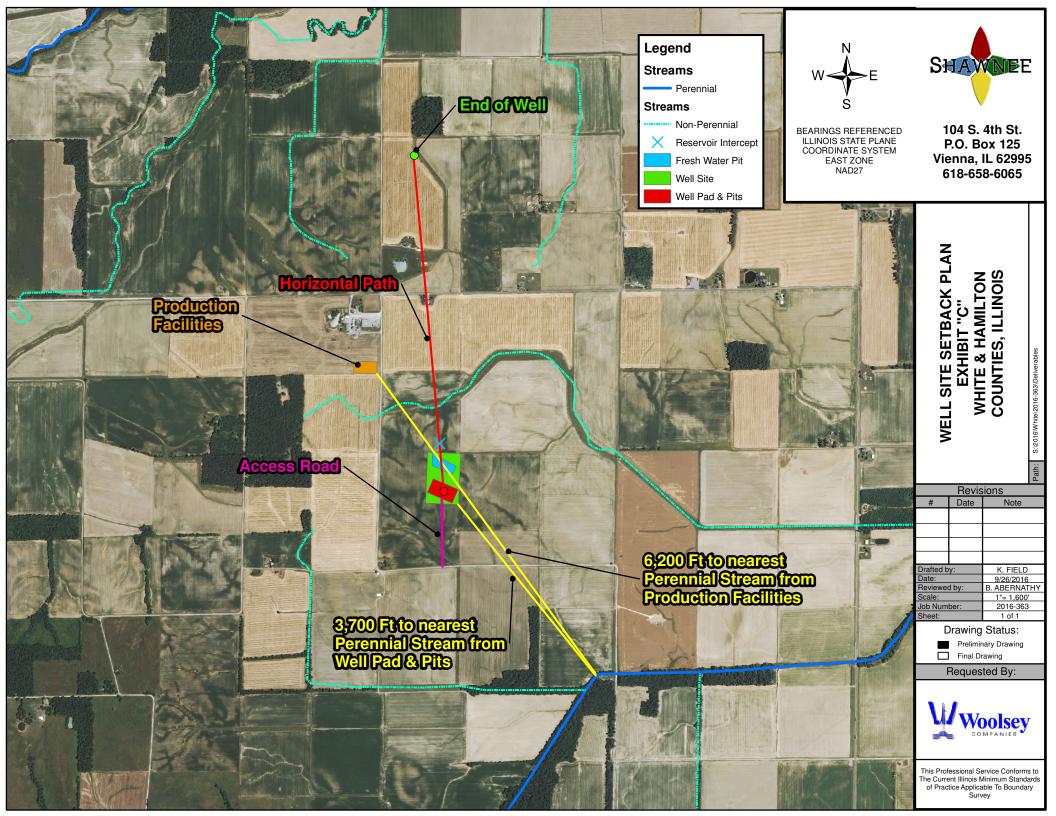
COMPLIANCE STATEMENT:

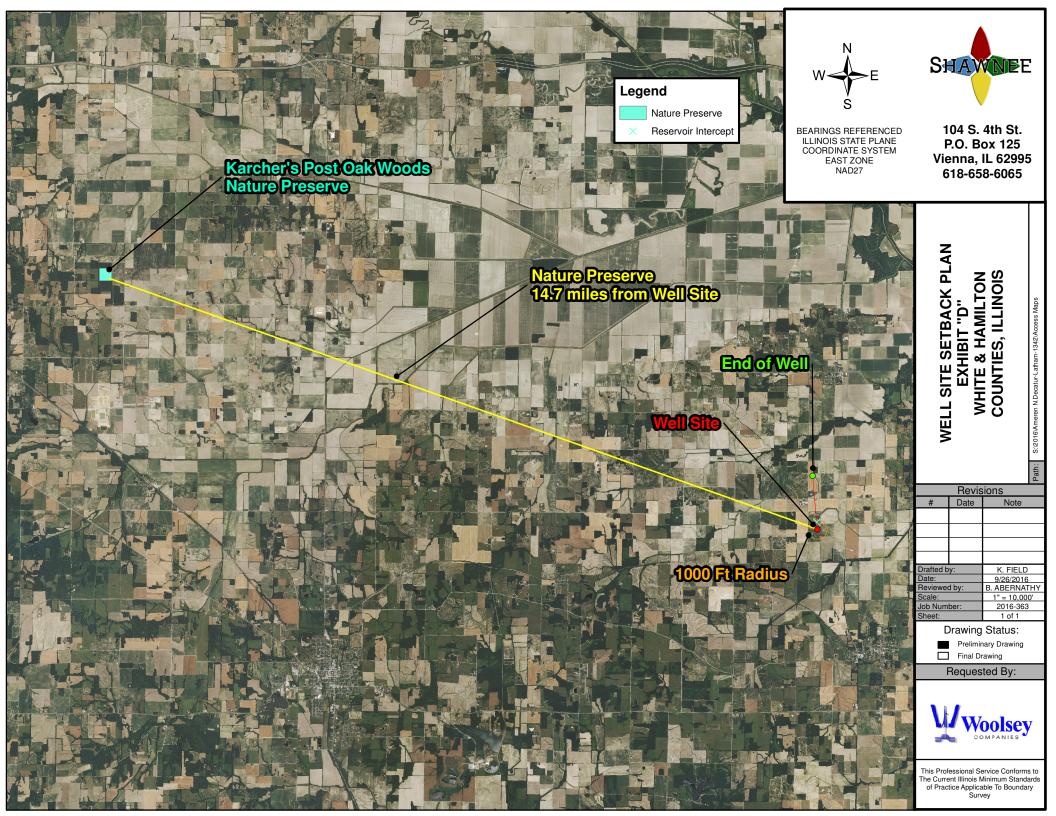
The proposed location of the well site is in compliance with the setback requirements of Section 245.400.

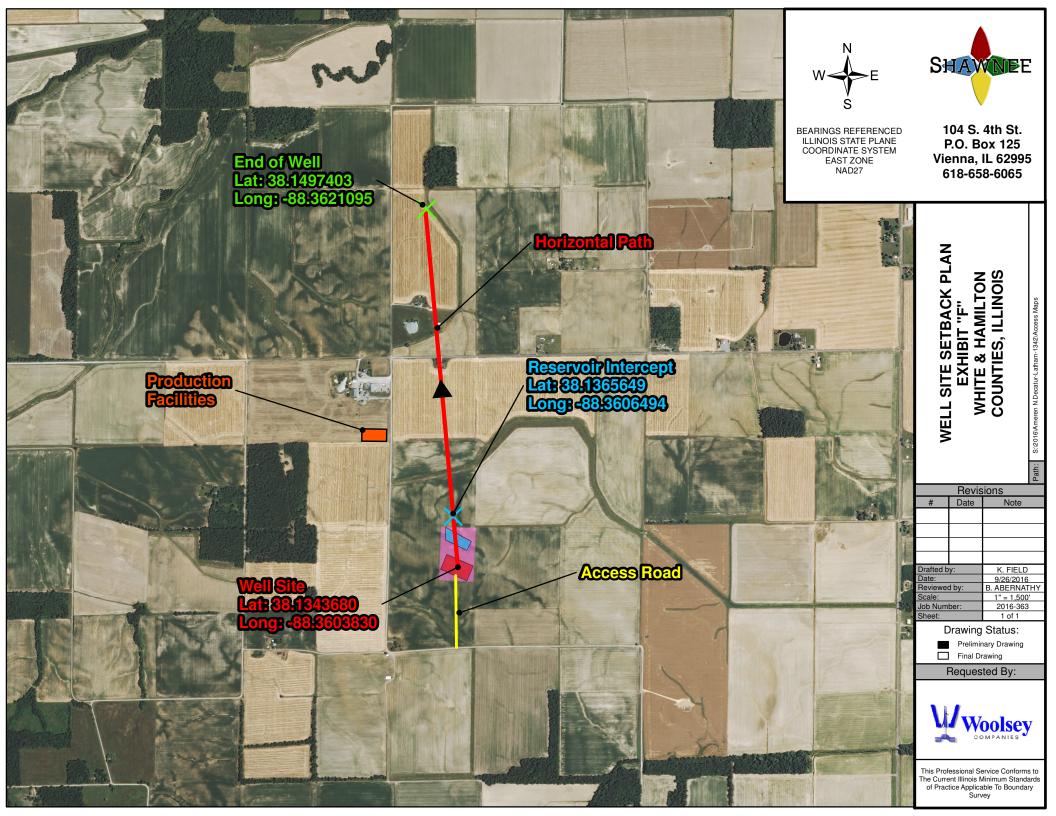




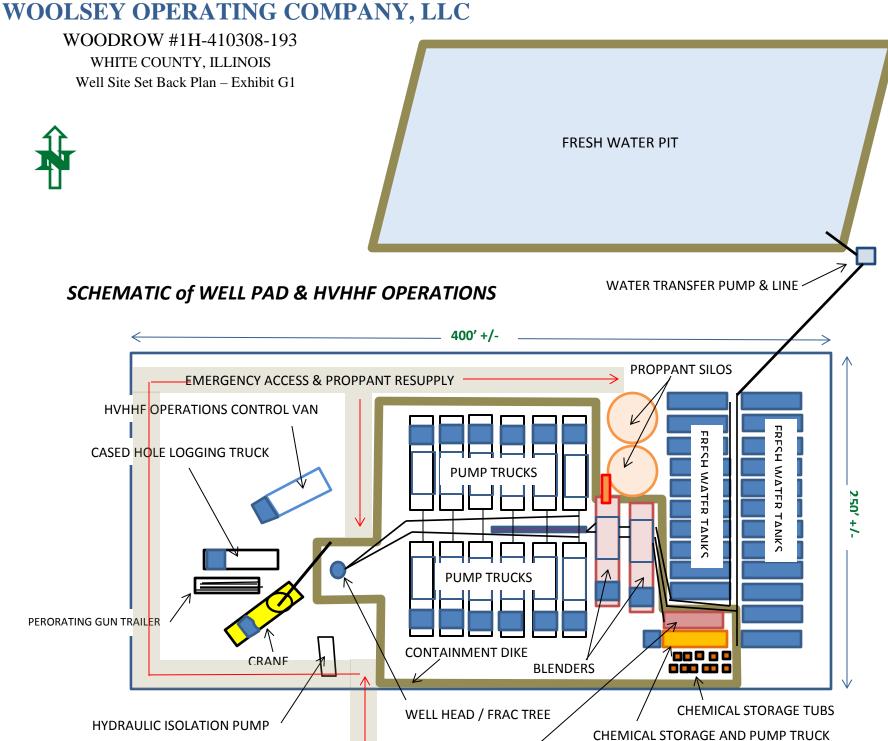








LEASE / ACCESS ROAD

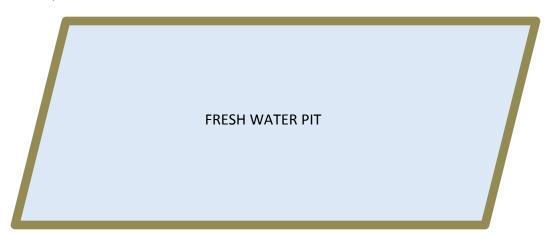


ACID STORAGE TANK

WOOLSEY OPERATING COMPANY, LLC

WOODROW #1H-410308-193 WHITE COUNTY, ILLINOIS Well Site Set Back Plan – Exhibit G2





SCHEMATIC of WELL PAD & HVHHF FLOW BACK OPERATIONS

