

Illinois Department of Natural Resources

One Natural Resource AL www.dnr.illinois.gov

One Natural Resources Way Springfield, Illinois 62702-1271

JB Pritzker, Governor Colleen Callahan, Director

MINUTES

Illinois Route 53 Expansion Land Alternative Use Task Force

Friday, May 27 11:00 AM

Virtual Meeting

Dan Lewis, Legislative Liaison and Advisor at the IL Department of Natural Resources and the point-person for administrative support for this Task Force, began the meeting shortly after 11:00 AM after confirming that there was a quorum present. All but Representative Dan McConchie and and Lake County Board Member Jessica Vealitzek were present. Doug Ower will be temporarily replacing Sam Beard as the representative from Livable Lake County.

Co-Chair and Senator Melinda Bush ran the meeting and began by asking if there were edits to the March meeting minutes, which had been posted to the task force's webpage on the IDNR website. Hearing no edits or comments, Mayor Bill Jacob motioned to approve of the minutes. The motion was seconded and subsequentally approved unanimously.

Senator Bush gave the floor to Midwest Sustainability Group Executive Director Barbara Klipp, who then experienced technical difficulties attempting to share her presentation. While those were worked out offline, Senator Bush asked that Visit Lake County's John Maguire give his presentation.

John Maguire gave his presentation (**attached**) on ecotourism and the potential economic impact that a greenway/trail could have on the communities along the corridor. The presentation described existing Lake County attractions and parks, other regional and Illinois examples of similar trails, such as the 606 in Chicago, the tourism and outdoor recreation goals outlined recently by Lake County Partners, and the importance of branding and marketing the trail. After the presentation, there was brief discussion about the distinguishable individual identities of the communities along the corridor and the simultaneous importance of an overall marketing strategy. There was general enthusiasm for a greenspace connector concept.

Senator Bush then gave the floor back to Barbara Klipp, who explained that this presentation (**attached**) would divided into three, with Pace Suburban Bus Director Linda Soto, Active Transportation Alliance Advocacy Manger Maggie Czerwinski, and herself presenting. Linda Soto presented first, discussing the importance of getting people to this proposed trail. She explained the concept of a multimodal transportation hub near the trail where visitors could access the trail by bus, rail, ride share, bike, etc. and would offer multiple amenities. Linda when on to discuss similar Pace projects, potential relevant infrastructure improvements, and the importance of encouraging

pollinators on this trail. Maggie Czerwinski presented next, focusing on the benefits of walking and biking trails to health, safety, local economies, the environment, and equity and inclusion efforts. Lastly, Barbara Klipp presented on the potential for interconnectiveity with trails and public transportion, potential trail amenities, biker and driver acommodations, the possibility of offsetting costs by installing fiber optic cables under the trail, and more.

There were no immediate questions after the presentation and because the meeting had gone over our intended length of time, Senator Bush asked that everyone bring their thoughts and questions on this presentation to the next meeting. Senator Bush then explained that the updated IDOT parcel maps and a discussion about decision-making and next steps for the task force will be addressed at the next meeting.

There were two public comments. Susan Zingle asked that the task force protect the land in the corridor. Chris Geiselhart of the Lake County Aubudon Society explained that this land, which she called a green community asset, is a habitat for local birds and wildlife and that it is also used as a refuge for migratory animals.

After no further discussion, the meeting was adjourned.

Minutes by Dan Lewis, IDNR dan.p.lewis@illinois.gov



Visit Lake County

#LetsGoLakeCou

The Official Destination Marketing Organization for Lake County, Illinois

Visit Lake County Mission:

Serve as the tourism champion and to market Lake County as a premier destination.

- * Increase visitor spending & overnight stays.
- * Contribute to economic vitality of Lake County and communities.
- * Provide sales & marketing expertise, as travel industry leaders.
- * The Certified DMO(Destination Marketing Organization) for Lake County.



Funding: State grant from hotel tax receipts, matched by 13 municipalities plus Lake County. 200+ industry partners & co-op advertising programs

Affiliated with the Illinois Office of Tourism








Promoting all of Lake County to a diverse mix of visitors and locals alike, highlighting the best attractions and amazing experiences we offer!





Visitors Map Guide

Top Website Searches

- 1. Calendar of Events
- 2. VLC Home
- 3. LC Restaurant Week Listings
- 4. Six Flags Ticket Guide
- 5. LC Restaurant Week Home
- 6. LC Libation Trail Home + Check-in
- 7. Lake County Road Trips
- 8. Summer Fest Blog
- 9. Fall Outdoors
- **10.** Winter Holiday Events Page
- 11. Jack-O-Lantern World
- 12. Trick or Treat Hours
- 13. Ravinia 2022 Blog
- 14. LC Restaurant Week Check-in
- 15. Spooks & Spirits Fall Campaign
- 16. 101 Things To Do under \$10
- **17.** Holiday Your Way Home (Winter)
- **18.** Special Offers Coupons
- **19. Fright Fest Guide**
- 20. Santa's Rock N Lights
- 21. Holiday in the Park Guide
- 22. LC Illuminates the Night Blog
- 23. Grayslake Balloon Fest
- 24. Dining Guide
- 25. Blog Home Page



LAKE COUNTY FALL OUTDOOR GUIDE Come explore our fail colors, cooler weather, and lake breeze... ne drive to eather Law Contr. Itmore With 170 ken and river, our Fait software of hill software park, balk, wetterns. Roue



IL BEACH STATE PAR

INDEPENDENCE GROV

FOREST PRESERVES

Top Seasonal Searches


Beaches Biking Birdwatching Boating Camping **Dog Friendly Events Farmers Markets** Fishing Golf Paddling/PWC **Run/Hike** Stargazing **Sports & Rec** Chain O' Lakes **Fort Sheridan Forest Preserves North Point Marina Illinois Beach State Park** Volo Bog

LAKE COUNTY SPRING OUTDOOR GUIDE

Come explore our outdoor beauty in the springtime

There are numerous outdoor venues to exclore nature in Like County during the springtime! With 120 lakes and rivers, enjoy **Blinois Basch State Park** in Zion off the shores of Lake Michigan and Chain O' Lakes State Park in Spring Grove. Flux, with enably 31,000 acress of Lake becare and the Lake County Forest Preserves, Lake County offers outdoor beauty and trails for those interested in hilling, failing, failin





ECOTOURISM

ec∙o·tour·ism NOUN

ecotourism (noun) · eco-tourism (noun)

tourism directed toward exotic, often threatened, natural environments, intended to support conservation efforts and observe wildlife

Miriam- Webster: Definition of ecotourism


: the practice of touring natural habitats in a manner meant to minimize ecological impact

Tourism/Outdoor Recreation Sites

Illinois Dept. of Natural Resources (IDNR) 2021 Annual Visitors:

Illinois Beach State Park: 1.2 million Chain O' Lakes State Park: 321,000 Moraine Hills State Park: 800,000 Volo Bog State Natural Area: 90,000

Outdoor Activities – Economic Impact In 2021 outdoor activities generated revenues of over \$3.2 billion (IDNR)









Lake County Forest Preserve District Visitors:

Estimated 4 million visitors pre-COVID with a 40% increase during the first year of COVID.





Lake County Partners' Comprehensive Economic Development Strategy

Excerpts:

Goal 2: Transformational Development

[...] Development should also be designed and built with environmental resiliency in mind, including green building practices, preservation of natural spaces and biodiversity, and clean energy generation.

Goal 3: Community Engagement

3.5. Make quality-of-life investments that will support tourism recovery and growth in Lake County and positively impact both residents and visitors.

3.5.1. Increase public access to natural resources and green spaces, including waterfronts and the forest preserve.

Expand trails and amenities for residents and visitors.

3.5.2. Connect trail systems to key thoroughfares to create viable commuter routes from residential areas to employment centers (see Strategy 2.3).



ILLINOIS' ROUTE 66 TRAIL

McLean County Section

Revitalizing the "Mother Road" for Transportation, Recreation and Historic Preservation

PROJECT DESCRIPTION

CAMPAIGN OVERVIEW

illinois' Route 66 Trail is a visionary project that will help preserve one of America's historic corridors while serving as a spine for illinois' trail networks. When complete, the trail will span 369 miles from Chicago to St. Louis-providing an incredible opportunity to walk or blke along sections of the original brick and pavement of the legendary Route 66 that once served as a highway gateway to the West. Illinois recognizes the significance of Route 66 to their past and future, and in the past several years, increased resources and funds have been directed toward the trail and other related preservation projects. Development of the trail is being championed primarily at the local level, with municipal investment aimed to bolster Main Street economies and connect communities, neighborhoods and parks.

McLean County has shown exceptional commitment as it leads the charge in completing its segment of the trail-set to be 37.2 miles long, with 16.5 miles complete by the end of the year. With additional state funding, local governments would be able to fill the 20.7-miles of gaps that exist between already completed sections of the trail. Providing a transportation resource to both residents and tourists, this part of the trail has significant potential to increase spending and health for the county. New trails would connect Lexington and Chenoa to Towanda, Bloomington-Normal, McLean, Shirley and Funks Grove. These towns have plans in place for their trail infrastructure investments, are committed to contributing local funds to restore the "Mother Road" and will continue to petition for state funding.



Lexington Parkway Segment of Illinois' Route 66 Trail | Photo by Alain Lubat

railstotrails.org/trailstransform | 🔽 🕢 🖬 @RailstoTrails | #TrailsTransformUS

LEAD AUTHORITY: McLean County TOTAL PROJECT COST: \$14,340,000 FUNDING PLEDGED TO DATE: \$6,667,066 FEDERAL: \$1,253,897 \$4,325,560 STATE: LOCAL: \$1,087,609 SHOVEL-READY: Three years or less Suburban, rural

TRANSFORMATIVE IMPACT

JOB CREATION An estimated 283 directly

TYPE:

TRANSPORTATION

Provides local connections between schools, parks and commercial areas strengthening neighboring communities by creating long-distance bloyding factitities

ECONOMIC IMPACT

Annual Route 66 spending totals \$132 million from Main Street businesses, cultural heritage tourism and museums. Tourists usually spend between \$1,500 and \$2,000.7 For every \$1 invested in tourism in illinois, \$9 in economic impact are generated.³

HEALTH IMPACT

Increased access to safe bike and pedestrian facilities for tourists as well as the more than 1 million residents living within 1 mile of the Route 66 Corridor.⁴

Estimated at 17 jobs per \$1 million sport, according to a study Transportation Officials (AASHTCH on American Recovery and Reinvestment Act (ABRA) pto creation; jobs in terms of full-time or National Trust for Historic Reservation, available at https://savingplaces.org/stories/toute-66-economic-benefits/LXXyOUnXgdU Former Brock Governor Bruce Rauser biobliobloci from the Stafe tractum report, available at https://meetia.en/ov/illnois.com/i Route 65 Exercise of the of tourism-amounces-robust-growthy Route 65 Exercise for an exercise of the state of Instell, 20668, 20Femattic 9, 20inteact 9, 20Study 9, F29C809, 04Synthesis ra

Get Your Kicks on Route 66, Illinois' Trail **McLean County, Illinois**

Development of the trail is being championed primarily at the local level, with municipal investment aimed to **bolster Main Street economies and** connect communities, neighborhoods and parks.

"For every \$1 invested in Illinois tourism, \$9 in Economic Development are returned"

-National Trust for Historic Preservation

railstotrails.org







"Old Plank Road Rail"

A 21.5 mile lightly trafficked pointto-point trail located near Joliet, Illinois that features a river and is good for all skill levels. The trail is primarily used for walking, running, nature trips, and road biking and is accessible year-round.









Connecting communities, people and natural areas.


oprt.org



Key City of Chicago agencies (Chicago Department of Transportation, Depart ment of Cultural Affairs and Special **Events**, Department of Housing and Economic **Development**, Mayor's Office for People with **Disabilities**, and the Chicago Police **Department**) worked seamlessly with the Chicago Park District, The Trust for Public Land, and dozens of other groups to turn the vision for The 606 into a reality.



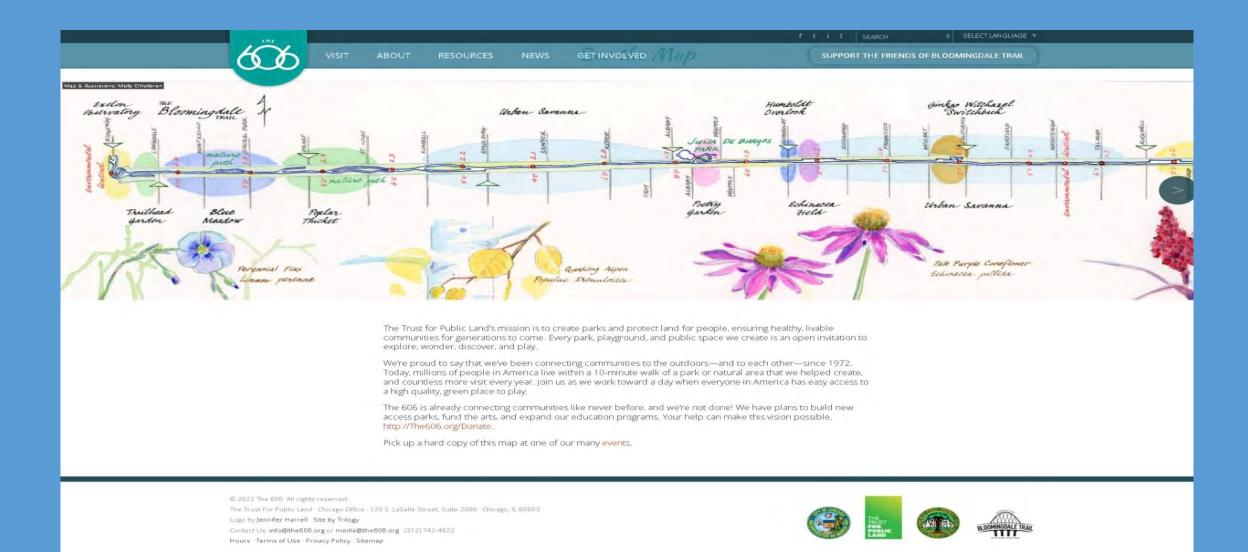
The 606 – The Bloomingdale Trail



The Trust for Public Land works with communities to create parks, including The 606

No matter the season, The 606's landscape rewards visitors with an ever-changing display of flowering shrubs, deciduous trees, and perennial flowers and grasses. Plants chosen for their seasonal interest also attract and provide habitat for birds, bees, and butterflies. Michael Van Valkenburgh Associates landscape architects created a series of distinct garden "rooms," drawing visitors through the 2.7 mile length of the Bloomingdale Trail.

The Trust for Public Lands



Distinct Zones - Garden "Rooms"



Former railroad right-of-way now features six parks, gardens, paths, events, art, architecture, athletics and connects several high-density residential/commercial neighborhoods, improving lifestyles, reducing crime, raising property values and the local economy.



A balanced approach to merging concepts

- The 606 case study has two sides growth management is necessary.
- If successful, this type of overall project could add to the economy and quality of life in Lake County.
- Economic impact would likely be positive to adjacent communities, and add greater recreation opportunities more people.
- The preservation ethic and investment priority relates back to Lake County Partners Economic Development Strategy.

Adjacent Attractions

- Natural Preservation Areas
- Wetlands
- Buffalo Creek Forest Preserve
- Forest Preserve & Park District Properties
- Long Grove Historic Village
- Access towards Lake Zurich, Lincolnshire, Buffalo Grove
- Hawthorn Woods Community Spaces
- Mundelein Commercial, Parks & School Properties
- Cross-access towards Libertyville, Wauconda
- Lake County Fairgrounds
- Prairie Crossing Community
- Prairie Crossing Metra/Transportation Hub
- Connects with Millennium Trail Routes
- Grayslake Rt.120 Business & links to Downtown
- The Lake County Libation Trail, Restaurants

Conceptual Features

- Protected Environmental Zones
- Preserved Wetlands
- Wildlife Habitats
- Birdwatching
- Walking/Hiking/Biking
- Gateway Features
- Public Gardens
- Art & Architecture Installations
- Athletic Fields
- Fitness Trails
- Accessible Recreation
- Adjacent Retail/Service
- Transportation Connections & Parking
- Public Amenities, Restrooms
- Performance Areas
- Picnic Shelters

Visit Lake County markets to local residents & visitors alike, 50/50.

- To attract visitors, what distinguishing features would be worth traveling for?
 What is special about this destination for residents?
- How does this complement and connect to our already developed reputation for great forest preserves and trails?

To make this a marketable destination, branding and a unique name & identity is key.

- Professional marketing guidance to position the project for success.
- Development visioning, enlisting community support, soliciting financial backing, seeking grant funding.
- Strong, long-term marketing plan to sustain interest and build enthusiasm.

This is a unique opportunity to create a destination with multiple zones that match the surrounding environment and supports each adjacent community's needs, but is developed under one master concept.

Visit Lake County Lifestyle



Live here. Work here. Visit here.

THANK YOU



@VisitLakeCounty #LetsGoLakeCounty

Maureen Riedy, President <u>Maureen@lakecounty.org</u> John Maguire, Community Outreach & Programs Director <u>john@lakecounty.org</u>

Multimodal Transportation Planning in a Green Corridor

CONNECTIVITY

TRANSPORTATION

More than 90 percent of travel in the Project area is by car. When it comes to commuting, about 7 percent of commuters use transit, primarily Metra lines.

- That being said, bus transit is limited in this area and there has been a growing desire from the area for expanded service (county-wide paratransit just started May 1st).
- 1. Inadequate travel options to reach regional destinations
- 2. Widespread congestion and unreliable travel
- The task force needs to propose efficient travel options that meet current and future transportation needs by improving access to regional destinations and by reducing congestion.

A Hub offers several transportation modes with connectivity by foot or bike trails and mass transit. Numerous amenities enhance the connectivity and convenience of the hub while including a green plaza transitioning to the corridor.



Convenience

People choose transportation mode based on what is the most convenient, in terms of time, price, proximity, and flexibility. Transportation & land use planning should consider diverse transportation options, including walking, cycling, public transit, TNC, etc. and account for land use factors that affect accessibility.



TRANSPORTATION HUB ELEMENTS

Amenities

- Bike Racks
- Vehicle electric charging
- o Shelter
- Restrooms
- Green Plaza
- Interactive Map
- Park N, Ride

Services

- Bike Rentals
- Bus & Paratransit
- Train
- Taxi/TNC
- Coffee shop/Café
- Lockers
- Free Wi-Fi & electronics charging



An affordable ride is right outside your front door.

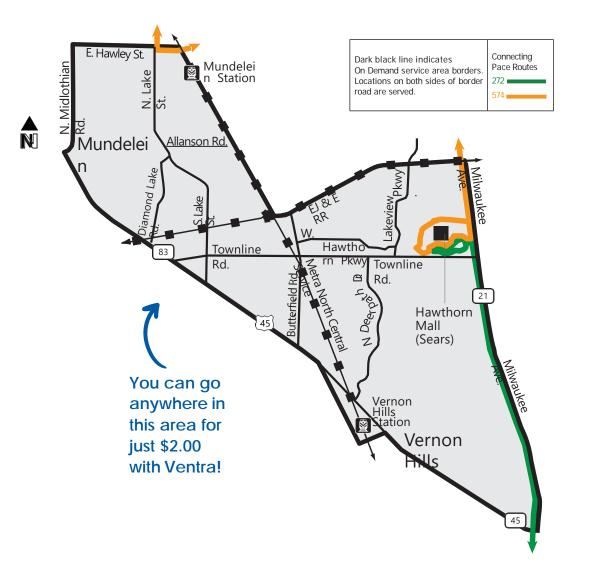
Pace On Demand service is a reservation based, curb-to-curb, shared ride service for commuters just like you.

Reserving your trip is easy. Book your trip online, or simply give us a call to go anywhere in the designated service area. Rides are booked on a first-come, first-serve basis, so make sure to reserve your ride at least one hour (or up to 7 days) in advance. Get out the door and on your way with Pace On Demand.

At the Hawthorn Mall, pickups do not need to be prearranged. See schedule on reverse. On Demand service is wheelchair accessible and is open to the general public.

Pace On Demand accepts cash, Ventra[®], Ventra transfers and honors the Reduced Fare Policy for eligible customers. For more information, visit **PaceBus.com**.

\$1.00 fare is available to seniors, persons with disabilities, Medicare card holders, and military personnel.



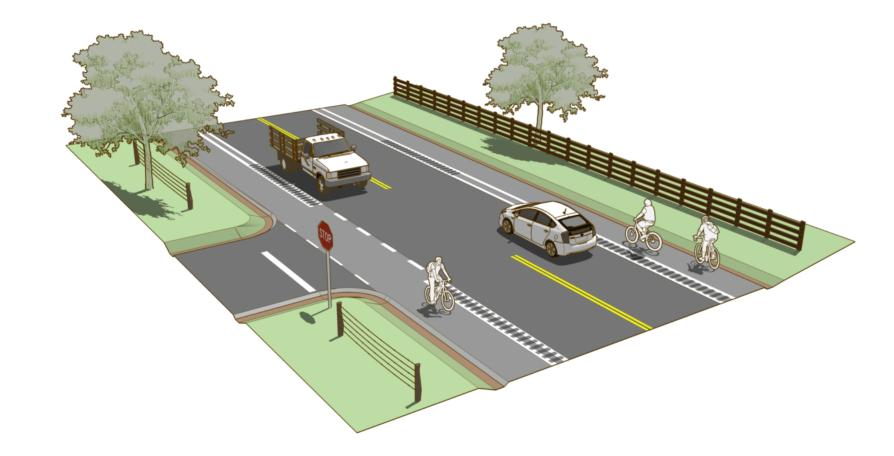


You can also catc the bus at these times and this location, with no booking necessar

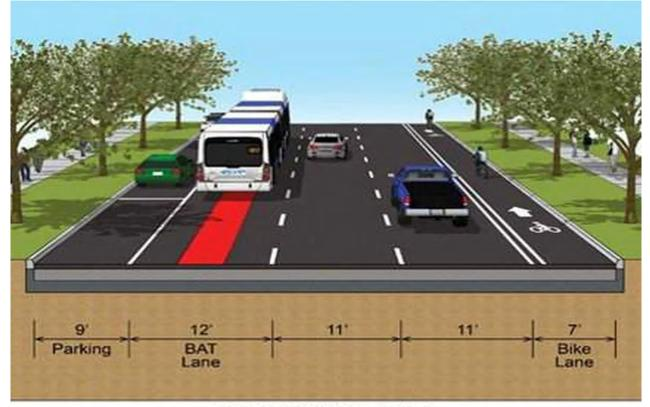
_



Existing roads could be enhanced to connect to trails and transit - Bike lane on either side as shown below.



BUS LANE-EXPRESS



PROPOSED - Alt 1 Parking on Left and Buffered Bike Lane on the Right 1st Avenue N and S 20th Street - 31st Street

TRANSPORTATION HUB POSSIBILE OPTIONS

AT TRAIN STATION

• Prairie Crossing

PARK N' RIDE

• Buffalo Grove

• Mundelein

• Mundelein

• Vernon Hills

• Vernon Hills

Metra Bike Car

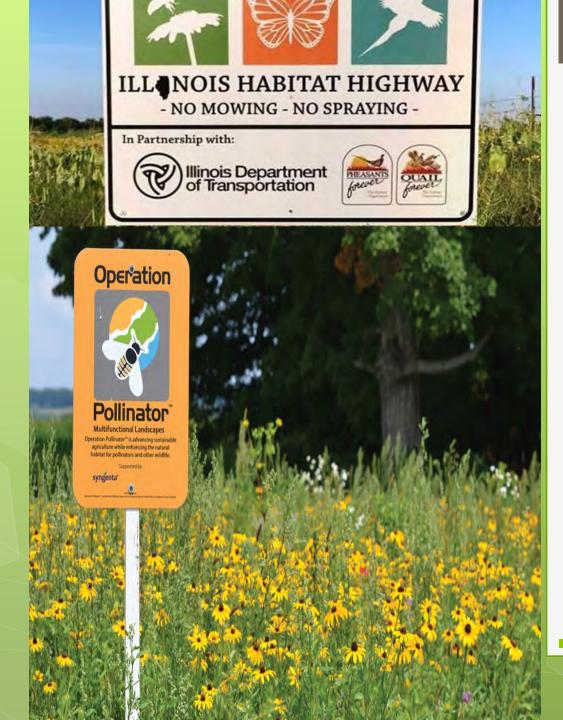


Bus shelter with real time bus tracker, both audio and visual!



Easier ADA accessibility with raised bus platforms. Bike rack on all buses.





POLLINATOR HIGHWAYS

A growing number of transportation agencies have implemented pollinator habitat programs (e.g., lowa Living Roadway Trust Fund, Illinois DOT Monarch Program, Monarch Highway, Ohio Pollinator Habitat Initiative), and best management practices and resources have been developed for pollinator habitat in roadside rightsof-way.

There are many native plants that are able to thrive in the highly disturbed, compacted, and nutrient-poor soil that remains following road construction while also providing valuable resources for pollinators. Additionally, the maintenance of roadsides as turf grass provides few resources for pollinators (and other animals) and is costly.

Value of Native Plants in Roadside Plantings

"Growing native plants on roadsides needs to be routine." -- Carmelita Nelson, Minnesota Department of Natural Resources

Bees are the most efficient pollinator; a single bee colony can pollinate 3 million flowers a day.

We Need a Bee Highway!



Benefits of Trails, Walking & Biking

- Health & Safety: Increase physical activity, reduced crashes, reduced respiratory disease
- Economy: Low or no cost, supports businesses and local economy
- Environment: Reduces air pollution
- Equity & Inclusion: Not everyone owns or can afford or drive a car!
- Creates community & improves quality of life!



Trails promote positive changes in public health by promoting physical activity and making it easier for people of all abilities to get moving.

Why this matters?

- Childhood obesity has tripled in the U.S. over the last 30 years. Illinois ranked 9th in the country in obese adolescents.
- In Lake County 23% of adults are obese and 34% are overweight.
- Unhealthy weight gain increases one's risk for diabetes, cardiovascular disease, and some types of cancer.

Trails help neighborhoods get moving

The Indiana Trails Study, which looked at six towns statewide that added trail systems found that over 70% of comunity members reported getting more exercise because of their trails.

Rails to Trails
 Conservancy



Trails are good for community health

A cost/benefit analysis of a trail building program in Lincoln, Nebraska found that for every dollar invested in trails, the community saved \$2.94 in reduced medical costs, a nearly 300% return on investment!

• American Heart Association

Other health benefits

- A 30-minute round-trip bicycle commute is associated with **better mental health** in men.
- Women who walk or bike 30 minutes a day have a lower risk of breast cancer.
- Teenagers who bike or walk to school watch less TV and are less likely to smoke than their peers who are driven.
- 120 minutes a week in nature is associated with good health, wellbeing, and lower levels of illness and stress.

Trails make communities more attractive places to live, shop, and visit, boosting local economies and helping small business.



Economic Benefits

Trails create jobs

• Bicycle and pedestrian infrastructure projects create up to **double the jobs** of road infrastructure projects per \$1 million spent.

Trails reduce car dependence

• The **cost of owning a car** is over \$9,000 by year, compared to the annual cost of \$300 to own a bike. Better infrastructure makes it easier for people to use alternative transit and reduce their dependence on a car.

Economic Benefits

Trails impact home values

- When communities build trails, the improved walkability has been shown to **positively affect neighborhood home values**.
 - CEOs for Cities, "Walking the Walk: How Walkability Raises Home Values in US Cities

Trails direct money into the community

- Recreational hiking is a booming industry. Annual direct spending by trail users increased from \$7.62 billion in 2002 to \$40.8 billion in 2008, with growth expected to continue in the future.
 - American Trails, "Economic Benefits of Trails"

Local businesses benefit from trails

- A survey of small business owners located near a trail in Pennsylvania found that 25% of their revenue came from people visiting the trail.
 - American Trails, "Economic Benefits of Trails"

Communities need trails to attract development

 According to the National Association of Homebuilders, "trails consistently remain the number one community amenity sought by prospective homeowners." New homeowners mean new businesses, growth for the community, and a stronger tax base.

Environmental Benefits

Trails help the environment by giving people more choices in how they get around for transportation or recreation.

This results in:


- Reduced greenhouse gas emissions from reduced motor vehicles traveled, gas use, and emission exhaust
- Cleaner air
- More sustainable urban and natural environments
- An overall healthier ecosystem



Equity & Inclusion

Not everyone can afford or drive a car!

- About 1/3 of the state population does not drive, including people with disabilities, seniors, and youth.
- 1/3 of **poor minorities lack access to a car** (12% for poor whites)
- 560,000 people with disabilities never leave their homes due to transportation difficulties
- Older adults who no longer drive make fewer trips for health care, shopping, visiting family



Equity & Inclusion

Connectivity means: freedom, social interaction, and staying healthy for all.

Community	Race				Ethnicity	A	ge	Share HH Below Poverty	
Demographics (2015)			Asian Other		Uisnonia	Under			
	White	Black	Asian	Other	Hispanic	19	65+	Poverty	
Grayslake	83.3%	3.6%	7.5%	5.5%	12.0%	30%	8%	6.6%	
Mundelein	82.8%	2.4%	8.6%	6.2%	28.9%	27%	10%	6.6%	
Long Grove	79.3%	3.5%	13.4%	3.8%	6.0%	30%	12%	2.4%	
Hawthorn Woods	88.9%	1.9%	8.1%	1.1%	4.4%	28%	13%	2.8%	
Kildeer	86.1%	1.4%	10.9%	1.6%	6.1%	30%	12%	3.9%	



Benefits of Trails, Walking & Biking

- Health & Safety: Increase physical activity, reduced crashes, reduced respiratory disease
- Economy: Low or no cost, supports businesses and local economy
- Environment: Reduces air pollution
- Equity & Inclusion: Not everyone owns or can afford or drive a car!
- Creates community & improves quality of life!



ROUTE 53 CORRIDOR LAND USE TASK FORCE

MULTI-MODAL TRANSPORTATION PRESENTATION

MAY 27, 2022

0

53 CORRIDOR DEMOGRAPHICS (FROM THE TRI-COUNTY ACCESS REPORT)

COMMUNITY RESOURCES AND FACILITIES; AFFECTED ENVIRONMENT; SYSTEM ALTERNATIVES

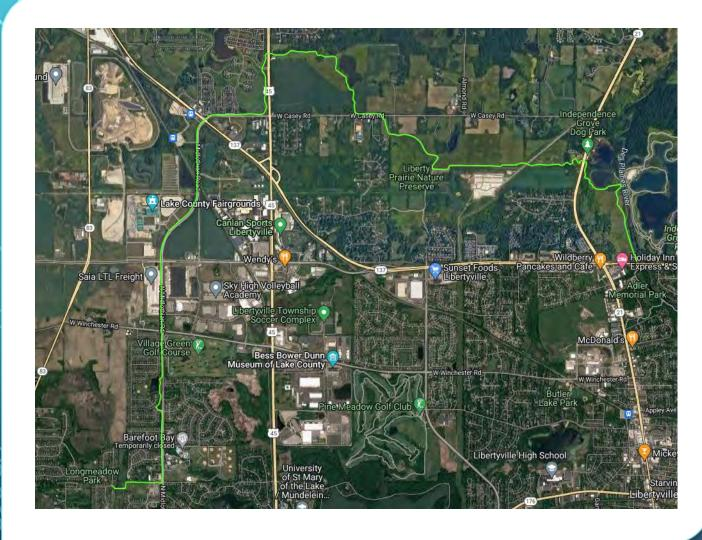
	Population		Race			Ethnicity	Age								
Community 2000 2015	2015	% Change 2000- 2015	the second second second second second	Hispanic ^b	Under 19	20 to 34	35 to 64	65 Years and Older	Median Age	Median HH Income	Share of HH Below Poverty				
TCA Study Area	1,544,368	1,628,050	5.4%	80.5%	4.8%	8.0%	6.7%	17.2%	27%	18%	42%	13%	39.1	\$74,230	8.5%
2-mile Analysis Area	123,573	132,210	7.0%	75.3%	2.5%	9.4%	12.7%	21.8%	27.2%	18.9%	42.1%	11.7%	37.9	\$84,550	8.1%
Grayslake	18,506	21117	14.1%	83.3%	3.6%	7.5%	5.5%	12.0%	30%	17%	45%	8%	37.5	\$81,367	6.6%
Mundelein	30,935	31624	2.2%	82.8%	2.4%	8.6%	6.2%	28.9%	27%	20%	43%	10%	37.4	\$76,750	6.6%
Long Grove	6,735	8086	20.1%	79.3%	3.5%	13.4%	3.8%	6.0%	30%	11%	48%	12%	44.0	\$188,182	2.4%
Hawthorn Woods	6,002	7634	27.2%	88.9%	1.9%	8.1%	1.1%	4.4%	28%	7%	52%	13%	43.6	\$152,781	2.8%
Kildeer	3,460	3938	13.8%	86.1%	1.4%	10.9%	1.6%	6.1%	30%	10%	49%	12%	46.3	\$154,563	3.9%
Palatine	65479	69188	5.7%	70.5%	3.0%	13.7%	12.8%	18.6%	27%	20%	41%	12%	37.6	\$71,573	8.5%

Table 4-69. Corridor 16 Demographic Characteristics (2000-2015)

⁴ Includes American Indian and Alaska Native, Native Hawaiian and Pacific Islander, Other Races, and those identified by two or more races.

^b As presented in FHWA Order 6640.23A, Hispanic or Latino populations are classified as a minority group, regardless of race. Consistent with U.S. Census data, Hispanic or Latino origins are considered as ethnicity data and a separate designation from race data.

Sources: Chicago Metropolitan Agency for Planning, Esri, SB Friedman, U.S. Census Bureau.



EXISTING TRAIL CONNECTIONS

С

Trail	Approximate Location	Comment				
Buffalo Creek Forest Preserve Trail	0.1 mile east of the corridor at MP 9.3	LCFPD trail through Buffalo Creek Forest Preserve. Permits hiking/walking and biking				
Unnamed trail	Crosses Corridor 16 at MP 9.3	Extends from Long Grove Soccer Park west to IL 53				
Unnamed trail	Parallels corridor from MP 11.3 to MP 11.5	Trail travels through Glenstone Park				
Heron Creek Forest Preserve Trail	0.2 mile east of the corridor from MP 11.7 to M 12.1	LCFPD trail through Heron Creek Forest Preserve				
Unnamed trail West of the corridor from IL 22 (MP 12.2) to Old McHenry Rd (MP 12.8)		Trail system through Kemper Lakes				
Unnamed trail	0.15 mile east of the corridor at MP 16.2	Trail through Mundelein Park District's Wortham Park				
Orchard View Park 0.15 mile east of the corridor at MP 16.2 Trail		Trail through Mundelein Park District's Orchard View Park				
Wilderness Park Trail	0.6 mile east of the corridor at MP 16.3	Trail through Mundelein Park District's Wilderness Park				
Cambridge Country Park Trail 0.3 mile east of corridor		Loop trail around Mundelein Park District's Cambridge Country Park Pond				
Millennium Trail	Crosses the corridor at Hawley Street (MP 17.2)	30-mile-long trail owned by LCFPD				
Prairie Crossing Bike Path	Begins east of Corridor 16 at the intersection of Hawley Street and Midlothian Rd.	Travels north for approximately 5 miles to IL 120. Serves residential, commercial, industrial, and recreation areas				
Leo Leathers Park Trail	Crosses the corridor at MP 17.5	Loop trail through Mundelein Park District's Leo Leathers Park				
Longmeadow Park Trail	0.15 mile west of the corridor at MP 18.3	Trail through Mundelein Park District's Longmeadow Park				
Asbury Park Trail	0.1 mile east of the corridor at MP 18.8	Loop trail through Mundelein Park District's Asbury Park				
Peterson Road Bike Path	Crosses the corridor at MP 19.7	Rus parallel to Peterson Road, owned by the Village of Grayslake; 10-foot paved walking/biking path				

TRAIL CONNECTION LIST FROM THE TRI-COUNTY ACCESS STUDY

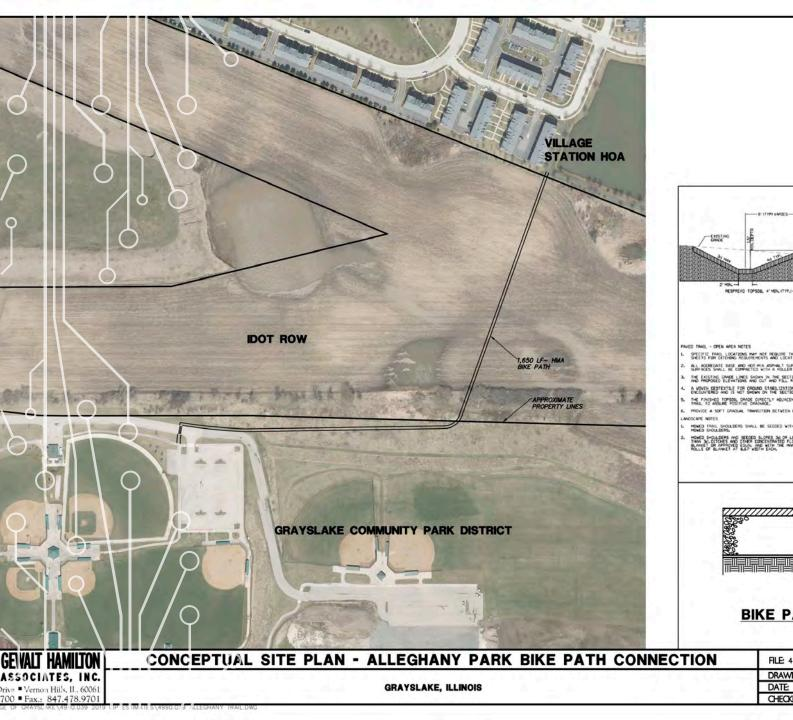
O

MORE TRAIL CONNECTIONS

Table 4-72. Trails, Corridor 16 Analysis Area

Trail	Approximate Location	Comment
Grayslake Bike Path	Crosses the corridor at MP 21.7	Village of Grayslake; runs through Tooterville Park

We can work with local communities, the state and the county to make connections and access to the trail within individual communities



GRAYSLAKE TRAIL REQUEST

WILDLIFE CORRIDOR – WHAT IS THAT?

Connecting the Landscape So Wildlife and People Can Thrive






GRADE SEPARATIONS WHERE TRAIL CROSSES ROADS

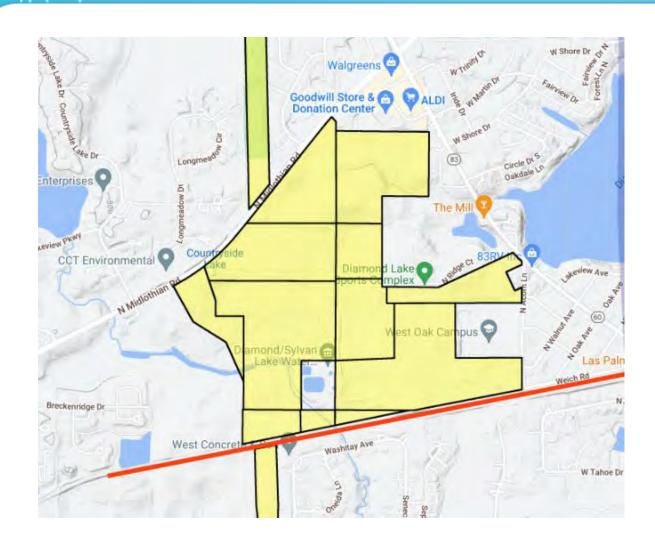


Possibly use wetland mitigation money for them



DESIRED TRAIL AMENITIES

- Benches
- Picnic Areas
- Water Fountains
- Way Finding
- Washrooms
- Accessibility for all including people with disabilities strollers and senior citizens Lodging or camping



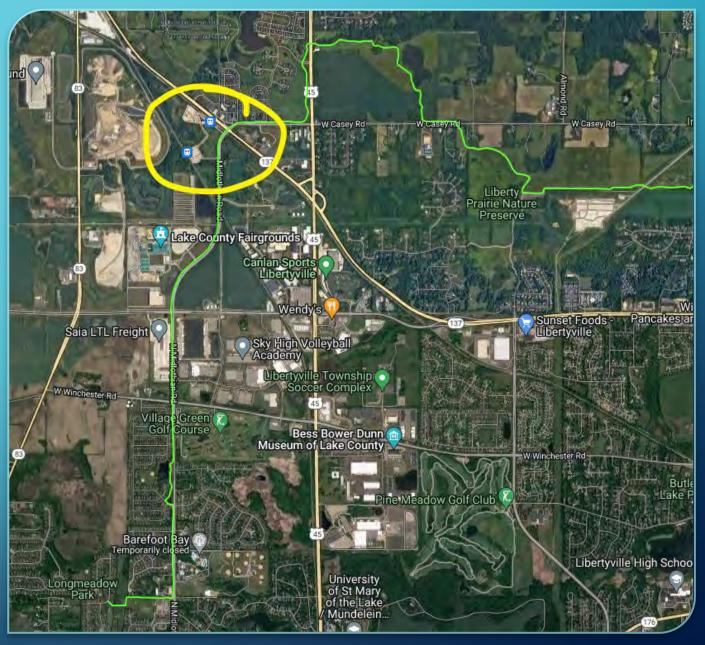
Ó

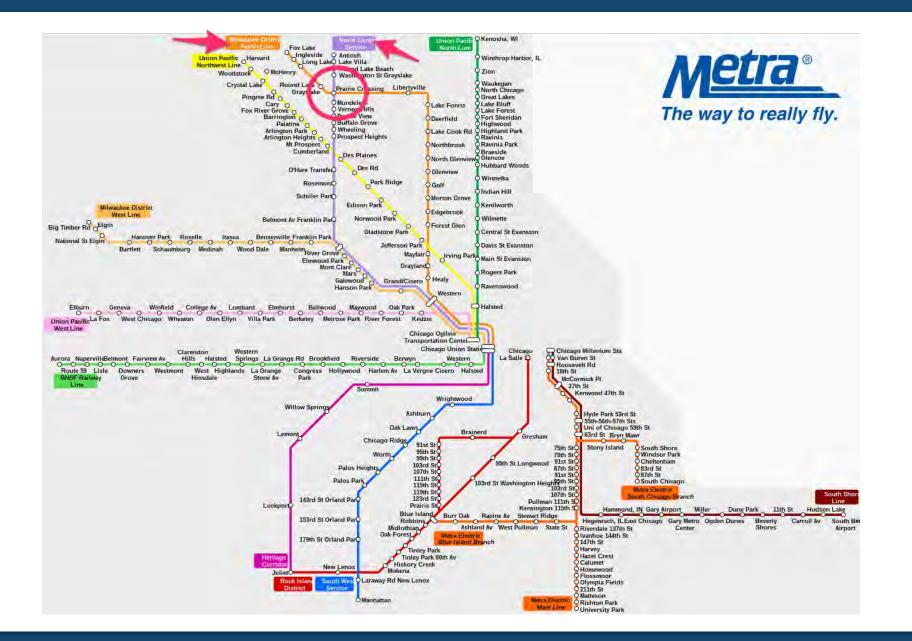
0

POSSIBLE FUTURE TRANSPORTATION HUB

METRA

- There are two Metra lines at the top of the corridor
- Metra Milwaukee North and Metra North Central Lines





North Central Service Line



Effective 9/7/2021

Due to the COVID-19 pandemic, unless otherwise specified, the following schedules are temporarily in effect. Metra will announce schedule changes on metra com and through social media outlets.

On WEEKDAYS, the below Alternate Schedule is temporarily in effect. There is NO WEEKEND SERVICE on North Central Service.

Antinch to Chieses	100	102	108	110	112	116
Antioch to Chicago	a.m.	a.m.	a.m.	a.m.	a.m.	p.m.
Antioch	5:20	5:58	6:38	7:00		
Lake Villa	5:26	6:03	5:44	7:06		-
Round Lake Beach	5:30	6:07	6:48	7:10		
Washington St (Grayslake)	5:33	6:10	6:51	7:13		
Prairie Crossing.	5:38	6:15	6:56	7:18		-
Mundelein	5:44	6:21	7:02	7:24		
Vemon Hills	5:50	6:27	7:08	7:30		
Prairie View	5:53	6:30	7:11	7:33		
Buffalo Grove	5:57	6:35	7:16	7:38	8:23	4:10
Wheeling	6:01	6:39	7:20	7:44	8:28	4:16
Prospect Hts	6:06	6:44		7:48	8:33	4:20
O'Hare Transfer	6:17	6:56		7:59	8:45	4:31
Rosemont	6:20	6:59		8:02	8:48	4:34
Schiller Park	6:23	7:02	-	8:05	8:51	4:37
Franklin Park	6:27	7:06	-	8:09	8:55	4:41
River Grove	6:32	7:11	-	8:15	9:00	4:47
Western Ave	6:44	7:23	7:50	8:26	9:12	4:58
Chicago (Union Station)	6:55	7:36	8:03	8:39	9:25	5:11

and the second						
Chicago to Antioch	101	107	109	113	115	117
Chicago to Antioch	a.m.	p.m.	p.m.	p.m.	p.m.	p.m.
Chicago (Union Station)	7:10	3:00	4:25	5:01	5:35	6:00
Western Ave	7:19	3:09	4:34	5:10	5:44	6:09
River Grove	7:31	3:21	4:46			6:21
Franklin Park	7:35	3:25	4:50		5:58	6:25
Schiller Park	7:38	3:28	4:53		5:01	6:28
Rosemont	7:41	3:31	4:56		6:04	6:31
O'Hare Transfer	7:44	3:34	4:59		6:07	6:34
Prospect Hts	8:01	3:46	5:11		6:19	6:46
Wheeling	8:06	3:51	5:16	5:44	6:24	6:51
Buffalo Grove	8:10	3:55	5:20	5:48	6:28	6:55
Prairie View			5:24	5:52	6:32	6:59
Vernon Hills			5:27	5:54	6:35	7:02
Mundelein		1.11	5:33	6:00	6:41	100
Prairie Crossing.		1	5:40	6:05	6:4	7:15
Washington St (Grayslake)		1.11	5:49	6:09	6:57	7:24
Round Lake Beach		-	5:53	6:13	7:01	7:28
Lake Villa			5:56	6:17	7:04	7:31
Antioch		1	6:05	6:28	7:13	7:40

8/18/21



ACCOMMODATIONS FOR DRIVERS

- Limited parking along the route
- Charging stations
- Park and Rides



CYCLING

- Desired amenities:
 - bike racks
 - bike friendly access
 - grade separations or crosswalks
 - water fountains
 - bike repair shops
 - Security cameras for bike racks whenever possible



BIKE SHARING THROUGHOUT THE CORRIDOR


 Grayslake already has a pilot program. Perhaps we could piggy-back

 Sharing sites at transportation hubs and located appropriately in each town

Possibly coordinate with
 Mundelein train station as well

EQUITY AND INCLUSION FOR PEOPLE OF ALL AGES, INCOME LEVELS AND PHYSICAL ABILITIES

- Accessible trails for wheelchairs, strollers,
 - bikes...
- Resting places
- Tactile features for the blind
- Adjustments to the height and placement of signs
- Ramps and guardrails





 \bigcirc

 \mathbf{O}

OPPORTUNITIES



ECONOMIC DEVELOPMENT

- Cafes, restaurants, foodstuffs
- bike repair and sales
- equestrian (stables, rentals...)
- hotels, inns, B & B's
- camping
- outdoor equipment sales
- photography
- connections to other attractions, events and festivals
- ride sharing jobs

EW FACTS ABOUTO

30x30 PROTECTING 30 PERCENT OF AMERICA BY 2030

PUBLIC SUPPORT 73% of Westerners across the political spectrum support setting a national goal of protecting 30% of America's lands and oceans by 2030.6

THE PROBLEM

The continental U.S. loses an average of a football field¹ worth of natural area every 30 seconds

Human activity has severely altered 75% of the land and 66% of the ocean.²



the Earth will be ree of human impact by 2050.3




In the past few decades animal populations

THE 30x30 SOLUTION

Scientists say that protecting at least **7 A 0** of the world's lands and oceans by 🥥 🎧 and 50% by 2050, will be necessary to prevent mass extinctions and ecological collapse.5 Only






O of lands in the continental U.S. are in a mostly natural condition or could be

30 BY 30

- Presidential directive to conserve 30 percent of the nation's land and water by 2030
- There is/will be funding and resources available

 IDNR link to Illinois 30 by 30 **Conservation Task Force** https://www2.illinois.gov/dnr/ programs/30by30/Pages/def ault.aspx#:~:text=The%20miss ion%20of%20the%20Illinois,A ssembly%20by%20July%201 <u>%2C%202022</u>.



POSSIBLE COST OFFSET

- Fiber Optic Cable installation and leasing under the trail:
- 2 inch pipe underneath the trail
- Pennies on the dollar added to the cost of the trail cost
- Could be leased out and potential for millions per year in income

CHALLENGES

- No North Central Train service on weekends (Barbara) CN need double tracking (100's of millions) Plan to partner with LCP and LC and apply for RTA community planning grant to do a study on the potential economic development benefits to connecting Lake County to O'Hare on weekends and after 8PM
- Bus and train schedule coordination
- Who maintains the trail?
- Safety and no cameras at PC station
- Cost of ROW acquisition
- on (IDOT does not own all of the property)