
# Jim Edgar Panther Creek State Fish & Wildlife Area



13442 IL







\*Sunday Funday\* \*Bag Tournaments\* \*LIVE Music Every Saturday Night!\*

### Jim Edgar Panther Creek

State Fish & Wildlife Area

10149 County Hwy 11 Chandlerville, IL 62627 217-452-7741

### **Office Hours**

Monday - Friday
7:30 a.m. - 3:30 p.m.
Unless otherwise posted on the door

### Located

- 25 miles northwest of Springfield off State IL Route 125
- 10 miles northeast of Virginia
- 10 miles west of Petersburg and New Salem State Historic Site
- 10 miles northwest of Ashland

4 INTRODUCTION

5 HISTORY & LOCATION

7 VISITOR SAFETY

9 THE TRAILS

10 MAPS

15 CAMPING AREAS

18 WATER ACTIVITIES

19 HUNTING GROUNDS

Informative Resources
Illinois Dept. of Natural Resources
http://www.dnr.illinois.gov

Hunter Windshield Card http://dnr.illinois.gov/windshieldcard/index.asp

Jim Edgar Panther Creek https://www.dnr.illinois.gov/Parks/Pages/ JimEdgarPantherCreek.aspx

Camping & Shelter Reservations camp.exploremoreil.com or call (866)716-6550

Illinois State Police https://www.isp.state.il.us/



### **Publication Credits**

Graphic Design: Kaitlyn Copley
Publisher & Marketing: Jaime Chapman
Editors: Michelle Carty & Sally Lael

### **Photography Credits**

Kaitlyn Copley Brian DeLoche Bill Mitchell JEPC Staff Metro Stock

### Beardstown

### welcomes you to our shops and businesses

### Restaurants

Benny's Pizza

102 West 15th Street 217-323-5222

### **Dairy Queen**

817 East 4th Street 217-323-1843

### **El Pueblito**

112 East 2nd Street 217-909-4538

### La Cantrina Paletria

302 E 4th Street 217-909-4889

### Little Mexico

405 E 4th Street 217-909-4497

### McDonald's

#1 Plaza Drive 217-323-5955

### **River Port**

218 West Main Street 217-323-4533

### Sally's 4th Street Bistro

117 East 4th Street 217-909-4533

### The Star Café

9986 US 67 217-323-9777

### **Tyson's Diner**

701 East 4th Street 217-323-1964

### **Bars**

### **Mainstreet Tap**

119 West Main Street 217-909-4669

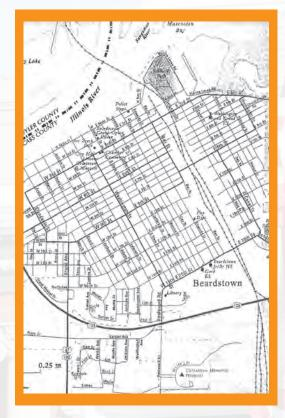
### The Nook

111 East 2nd Street 217-323-9986

### **Convenience/Gas**

### **Andrew's Mart**

1705 Grand Avenue 217-323-1800



### Retail

### **4 All Seasons**

801 ½ Grand Avenue 217-323-5125

### Antique Treasures, Simple Pleasures

119 State Street

### Beardstown Antique Mall

2104 Wall Street 217-323-4569

### Amy's Salon on 2nd Street

110 West 2nd Street 309-267-7617

For information, please contact:
Katie Vitale
Beardstown Chamber of Commerce

101 West 3rd Street, Beardstown, IL 62618

217-323-3271 • 217-440-8774 (cell)

www.beardstownil.org • info@beardstownil.org btwnms2008@gmail.com

### The Shoppe 209 State Street

209 State Street 217-323-2534

### The 220 Salon and Boutique

220 Washington Street 217-323-4505

### **Pharmacy**

### Moreland and Devitt Pharmacy

201 South State Street 217-909-4333

### **Retail Hardware**

### **Beard Implement**

216 W Fredrick Street, Arenzville (217) 997-5514

### S & R Marine & Equipment

815 East 15th Street 217-323-2730

### **True Value Hardware**

1351 Grand Ave 217-323-3554

### **Vredenburg Lumber**

814 East 4th Street 217-323-2207

### **Retail Grocery**

### Save A Lot

412 East 4th Street 217-323-2717

### Walmart

100 Lincoln Avenue 217-323-1340

### **Real Estate**

### Buffy Tillitt

10060 US-67 217-323-2100

### DeSollar Agency, Inc.

111 W Main Street 217-323-2623

### WELCOME TO JIM EDGAR PANTHER CREEK

Throughout 2023, we have made great changes here at Jim Edgar! To start off our year, we hired two more Site Technicians to help maintain and reclaim some areas that were not receiving the proper upkeep due to lack of site personnel. Next, we have added electricity to the C-16 Field Trial Barn on the south end of the site. This will be very helpful to the field trial organizations that utilize this area throughout the year. With the addition of electricity, we hope that adding a well will be in the near future as well!

Our State Biologists have been working hard to get ahead of the invasive plants in our prairie Regions and are having great success! By gaining this control of the plants, the Prairies can become native flora and fauna friendly.

This past year has been an extremely busy time for the two campgrounds: Prairie Lake and Questing Hills. Prairie Lake Campground is a great place to fulfill all of your camping needs, while Questing Hills Campground serves as our equestian friendly campsite! Both of these sites have reservable and first come availability!

Here at Jim Edgar, there are three lakes that provide both beautiful scenery and great recreational activities for everyone! Gridley, Prairie, and Drake Lake give the outdoorsman the opportunity to fish, boat, kayak, or canoe on their beautiful waters! For anyone looking to throw their line in, these three lakes also give you the chance to catch Bass, Bluegill, Crappie, Catfish, Muskie, and Trout!

Whether you are looking to camp, ride horses, bike, hunt, kayak, or fish our 16,500 acres can accommodate to all of your liking! Please call us at (217) 452-7741 for any questions you may have!

We look forward to seeing you at Jim Edgar Panther Creek State Fish & Wildlife Area!

### **Nick Norton**

T/A Site Superintendent

## CASS COUNTY

**Full Services in a Small-Town and Rural Environment** 

- Progressive Local Education Opportunities
- Extensive Support and Services for Senior Citizens
- Highly Rated Municipal and Rural Fire Protection
- County-Wide Ambulance and Paramedic Coverage
- Full Range of Social and Community Services

We have one of Illinois' lowest crime rates.
We welcome new residents, and we're a great place to start a business

### **Sponsored by the Cass County Board Members:**

Bill Merriman, Board Chairman; Bob Schultz, Eric Snellgrove, Amanda Ruppel, Gary Noe, Connie Starkey, Cass Wessel, Ramona Douglass, Kimberly Hance, Aaron French and Cathy Gibson.

Overall Economic Development Program Coordinator: Dustin Fritsche

County Clerk: Shelly Wessel Treasurer: Travis Cox Circuit Clerk: Brad Parlier Sheriff: Devron Ohrn States' Attorney: Craig Miller

### HISTORY & LOCATION INFORMATION











### **HISTORY**

Settled and farmed by the mid-1800s, the contiguous farmsteads that composed Jim Edgar Panther Creek were purchased from 1968-1974 by Commonwealth Edison for development of a coal-fired, electric-power generating plant and a 5,000-acre cooling lake. The company named the 16,550-acre tract "Site M" for nearby Menard County, where coal to fuel the power plant was to be mined. Commonwealth Edison leased about half of the acreage for cropland, and through a cooperative agreement with the IDNR also provided limited upland and forest game hunting. Through the years, hunters applying for permits to the area became well-acquainted with the Site M name. Commonwealth Edison abandoned its plans to build a power plant at Site M in the 1980s. By virtue of its size and location, Site M became an unparalleled opportunity for the IDNR to address critical conservation needs and meet outdoor recreation demands. With funds specifically designated for conservation purposes, the State of Illinois added the acreage to the public trust in June 1993, making Site M the largest tract ever acquired by the IDNR at that time.

Effective January 1, 2001, Panther Creek Conservation Area was absorbed into JEPC in an effort to avoid confusion and simplify site regulations. This brings the total acres of JEPC to 16,550. Panther Creek CA is now known as the West Open Unit.

### **CONSERVATION EFFORTS**

Forests, confined primarily to steep terrain, cover 6,000 acres of JEPC. Common hardwood species include American elm, black walnut, black cherry and several types of oaks, including white, black and bur. Because the timberland was affected by extensive logging and grazing through the years, the Department is managing this area to enhance its forest wildlife habitat. Scattered pockets of wetlands at JEPC are associated with upland depressions, farm ponds and drainage ways. Common plants in these areas include long-leaved and horned pondweed, duckweed, rice cutgrass, reed canary grass and bulrush, as well as black willow. A severely degraded segment of Cox and Panther creeks, near their confluence in the northwestern portion of the site, has undergone stream bank stabilization and is part of a model watershed project to improve the Illinois River system. Because agriculture on a lease basis is an integral management component for conservation and fiscal purposes, about 4,200 acre of JEPC are leased as cropland to farmers using conservation-oriented agricultural practices. Two manmade wetlands were constructed in 1999 as part of the road construction project. Since 1993, when the state began to manage the area, 1,200 acres of native grass, 820 acres of cool season grass, 180 acres of habitat strips, and 105 acres of trees have been planted in land that once was agriculture fields or pasture. An additional 670 acres have been idled and allowed to move towards forest through natural succession.



### NATURAL HERITAGE

An outstanding example of the original loess hill prairies of central Illinois is JEPC's Cox Creek Hill Prairie Natural Area. The 175-acre site encompasses remnants of scattered hill prairies composed of loess (windblown silt), which occur within forest openings on steep terrain where soils are droughty and well-drained. Among the plant species found on loess hill prairies are little bluestem, side-oats grama, fringed puccoon, wild petunia and prairie dock. Several rare Illinois plant species grow here. The small white lady's-slipper orchid has state-endangered status, while four other plants are listed as state-threatened species: savanna blazing star, pale false foxglove, large-seeded mercury and Hill's thistle.

Surveys have identified 87 species of breeding birds here as well. Among the notable residents are eastern bluebird, orchard oriole and lark sparrow, plus 11 warbler species, five types of woodpecker and three species of owl. Loggerhead shrikes, a threatened species in Illinois, have been observed at the site, as have endangered northern harriers and red-shouldered hawks.



### ACCESSIBILITY

<u>Parking lots</u> are oil and chipped, and there are accessible parking spaces at the office, check station, both campgrounds, group campgrounds, all three lakes, field trial barn and day use area. All parking spots are connected to concrete sidewalks. There is a wheelchair ramp at the park office. Motorized devices are only allowed with prior approval from park superintendent.

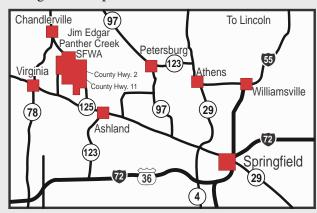
**Boat ramps and fishing piers** are available and located at Prairie Lake Day Use Area and Gridley Lake Day Use Area. Fishing piers are made of wood and can be slippery if wet or icy, and are appoximately 100' from the parking lot. Prairie Lake is located one mile West of our main entrance on the South side of County Highway 11. Gridley Lake is located on Gridley Road, 4.5 miles South of the main office.

Restroom facilities are available throughout the park. The majority are located in our two campgrounds. Prairie Lake Campground is located on County Highway 11 just 1/4 mile South of main office. Questing Hills Campground is located on Questing Hills Road, just off County Highway 2, 6.5 miles North of main entrance.

**Shower Houses** are also available and centerally located at each campground.

<u>Campsites and cabins</u> are available throughout the site. -There are three accessible campsites at Questing Hills Campground, and three campsites and two cabins at Prairie Lake Campground.

Service animals are welcome, and water hydrants are available throughout the park.





### VISTITOR SAFETY GUIDELINES

### **TIPS ON TICKS**









**DEER TICK** 

**LONE STAR TICK** 

BROWN DOG TICK AMER

**AMERICAN DOG TICK** 

### **Preventing Ticks**

Wear light colored clothing so you can easily see ticks. Use bug repellant that contains 20% or more DEET, picaridin, or IR3535 on exposed skin. Walk in the center of the trails. Treat clothing with product containing permethrin (DO NOT APPLY TO SKIN).


### **Checking for Ticks**

Always check your clothes, hair and body after being outdoors; Shower to wash any ticks off your body; Wash & dry clothes to remove ticks.



### Removing Ticks

If you find a tick attached to your skin, grasp it with tweezers as close to the skin as you can. Pull up on the tick with steady pressure. DO NOT SQUEEZE! Wash the bite area and your hands with soap and water. Dispose of the tick by sticking it to a piece of tape and placing in trash or by flushing it in the toilet.



Use tweezers to remove a tick from your skin.



### Esstre Notes

Remove ticks as soon as possible. If a tick's mouthparts remain in the skin, leave them alone. In most cases, they will fall out in a few days. DON'T use nail polish, petroleum jelly, or shot match to make the tick detach. If you develop a fever or rash (usually shaped like a bull's-eye) within several weeks of removing a tick, see your doctor. Be sure to tell the doctor when the bite occurred, and where you most likely acquired the tick. For more info visit www.cdc.gov/ticks.



### HELPFUL HIKING TIPS

Bring adequate supplies

Even hikers going on relatively brief hikes should pack supplies so they're safe. Pack supplies such as a compass, a map of the trails you'll be traversing, some basic first aid materials (bandaids, gauze, an antibiotic ointment, etc.), extra water, and extra food. Such supplies may be precautionary, but they're potentially invaluable in cases of emergency.

### Hilke in the sunlight hours

Hiking during the day allows hikers to take in nature at its sun-soaked best while reducing their risk of getting lost especially since site employees may not be accessible overnight. Some trails may also be home to nocturnal animals that can become startled and aggressive toward humans. When hiking, be sure to turn back at a time of day that ensures you can return to your vehicle in daylight.

### Let others know your plans

All hikers, but especially those hiking alone, should let loved ones know exactly when and where they're going hiking. This can make it easier for site

employees or rescue teams to find you Make sure you are visable a note in the glove compartment of clothing so they can be seen. plan to hike.

### Know the forecast

Weather can change in an instant, Get the right fit unexpected inclement weather. Short- cles. en hiking excursions if storms are in the forecast.

### Stay within your abilities

your abilities.

### **BIKE SAFETY BASICS**

if you get lost. You should also leave Bike riders should be dressed in bright

your vehicle explaining where you Make sure to equip your bike with a horn, bell and bright headlight.

so before heading out, hikers should A well-fitting bicycle helmet is a must, and check the local forecast and make any should be worn every time a bike is ridden. necessary adjustments to stay safe. The bike should fit you as well. Too big of a Be sure to include a rain jacket, sun-bike can be difficult to control. Carry items screen, ballcap, and warm clothing in a backpack or strapped to the back of the among your supplies to account for bike so belongings do not become obsta-

### <del>30 the Safe Way</del>

Cyclists should ride in the same direction as traffic on the far right-hand side. Cars Some people may consider hiking a should remain alert of cyclists sharing the leisure activity, but many trails can be road and give wide clearance when possiphysically challenging. Hikers should ble. Safe Kids suggest using hand signals stay within their capabilities and steer to alert others to your plans. Cyclists can clear of trails they do not feel like they extend the left arm out for a left turn; make can traverse safely. Stop by the park's a 90-degree angle with the left arm to indivisitor's center prior to beginning a cate a right turn. Putting the left arm down hike so you can get a list of trails and with the palm facing backward indicates identify which ones are best suited to stopping or slowing. Cycling safety is important as temperatures rise and more cyclists are on the road.



### THE TRAILS



### BIKING

JEPC offers a 17-mile off-road biking trail, as well as a 9-mile paved biking trail. The off-road biking trail is located around Prairie Lake. Trails are closed until 1:00 p.m. during all turkey seasons and closed sunrise to sunset during the 7-day deer firearm season. The rolling scenic trail traverses forests and grasslands and has many overlooks along the lake.



### HIKING

Off-trail hiking is available from parking areas positioned off public roads throughout the site. Because unmarked, open wells may exist in the area, caution must be used by individuals visiting JEPC. In addition to off-trail hiking, JEPC offers a 3-mile hiking trail around Gridley Lake and a 7-mile hiking trail around Drake Lake. A 17-mile hiking and mountain bike trail is around Prairie Lake. Twenty-six miles of equestrian trails in three loops are available to hikers and bikers with a reminder to yield to horseback riders. These trails have a lot of elevation changes.



### HORSEBACK RIDING

A 22-car/trailer parking lot, along with a 26-mile trail, are located in the northwest corner of JEPC on Questing Hills Road just off County Highway 2. The site has an equestrian campground at Questing Hills, with 51 electric sites. A south access to the equestrian trail is found at Q-4 parking lot situated between the 9-mile north loop trail and the southern 11- and 6- mile loops. The trails are open year round with the following exceptions; trails are closed until 1:00 p.m. during all turkey seasons, closed sunrise to sunset during the deer firearm seasons and closed on Tuesdays and Saturdays during the upland game season. Call the park office before arrival to check for weather related closures.











# JIM EDGAR PANTHER CREEK STATE PARK & WILDLIFE AREA QUESTING HILLS EQUESTRIAN CAMPGROUND

CIRCLED SITES ARE NOT RESERVABLE (FIRST COME, FIRST SERVED SITES)



# email: camphostjepc@hotmail.com

\$10. holiday premium charge on Memorial Day, July 4th, & Labor Day weekends

STREET ADDRESS:

400 02' 46" N 900 09' 51" W

Park Office (217) 452-7741

CHANDERVILLE, IL 62627

24928 Questing Hills Rd.

# Reservations available only at CAMP.EXPLOREMOREIL.COM

1-866-716-6550

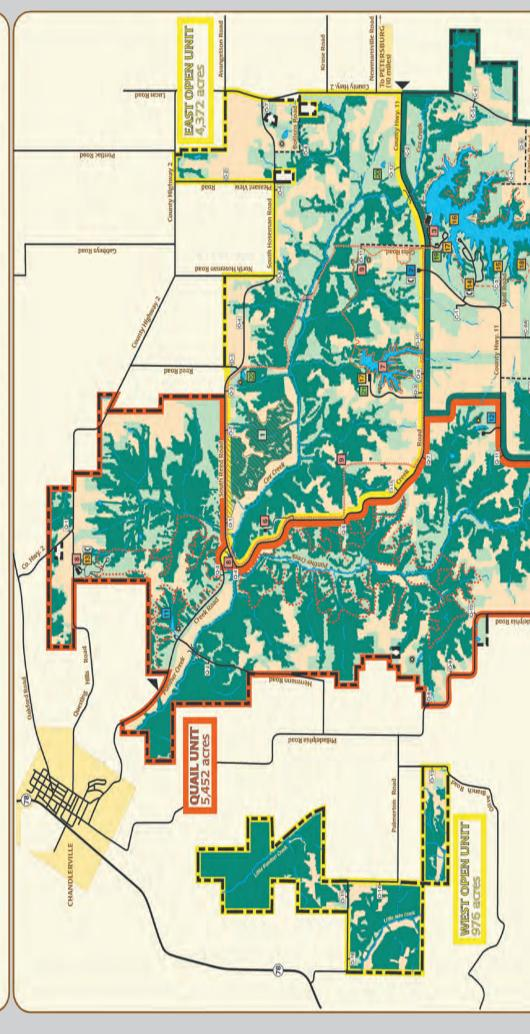


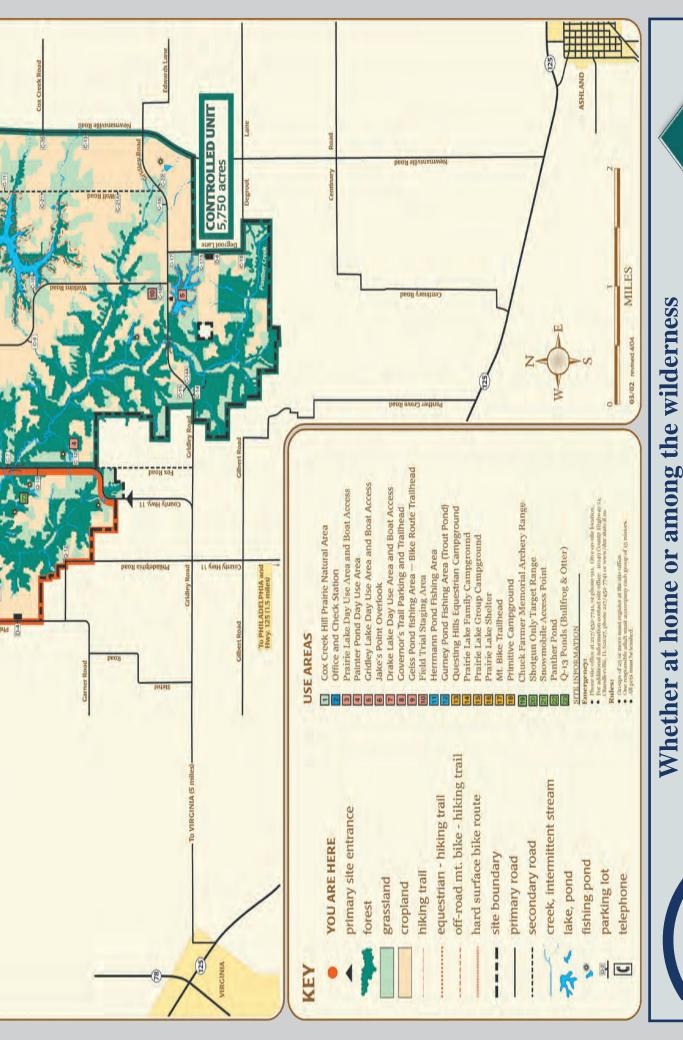
Map Compliments of CASSCOMM "Keeping You Connected" "WIFI" Available At Main Campsite Near Prairie Lake.

800-252-1799 • www.casscomm.com



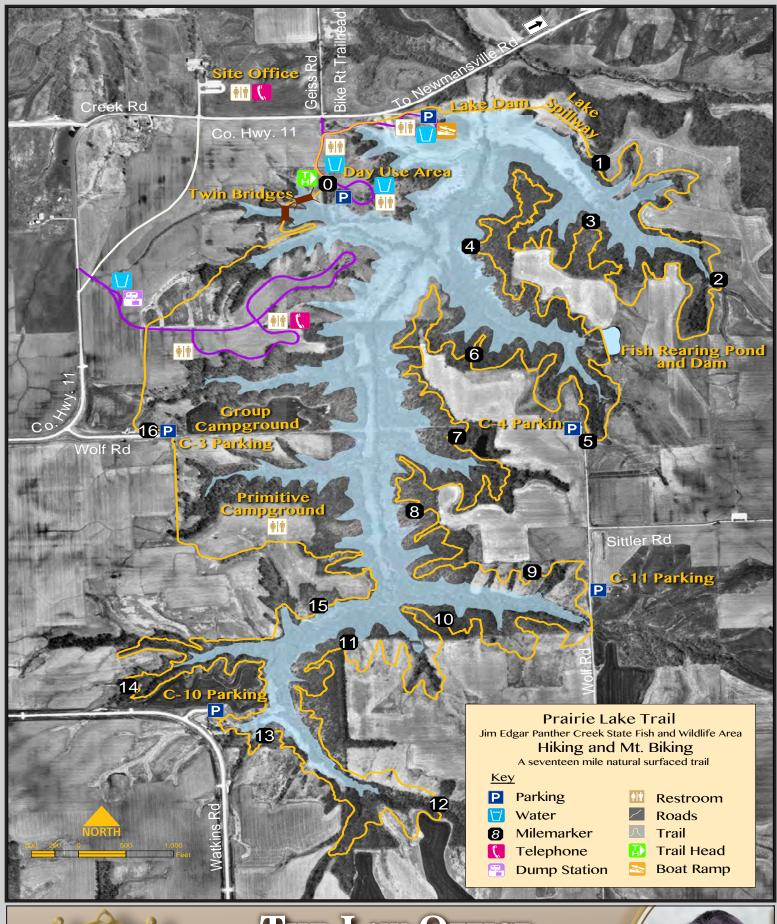








of Jim Edgar Panther Creek
Internet • TV • Phone
CASSCOMIM offers you outstanding service!

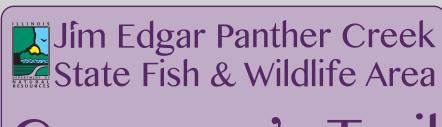




# THE LAW OFFICE OF CARRIE MAGERL

114 E. Second Street, Beardstown, IL (217) 323-3305 cmagerl@magerllaw.com





### TRAIL DESCRIPTION:

- Trail Length: 26.0 miles. Red: 9.0 miles. Orange: 6 miles.
- Difficulty: Moderate-Difficult.
- · Scenic Overlooks: 14.

### KEY:

### **YOU ARE HERE**



forest



grassland




cropland Governor's Trail



trail shortcut



trail mile markers



bike trail



site boundary



contour line=20 ft interval



intermittant stream



toilet

= bridge



low water crossing



Q-2 parking lot

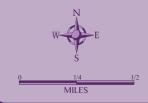
### SITE INFORMATION

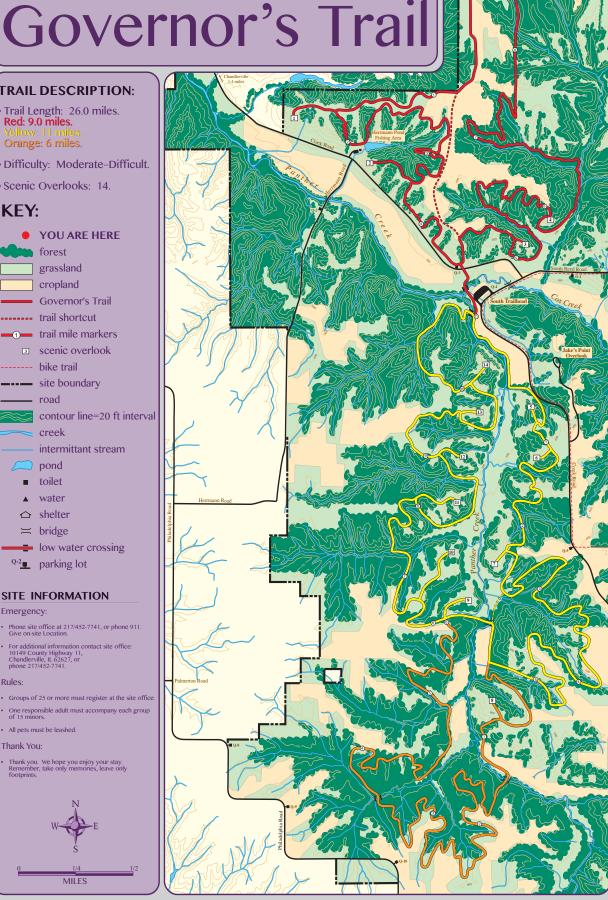
- Phone site office at 217/452-7741, or phone 911. Give on-site Location.

- · Groups of 25 or more must register at the site office
- One responsible adult must accompany each group of 15 minors

### Thank You:

Thank you. We hope you enjoy your stay. Remember, take only memories, leave only footprints.







CONNECT WITH US ( ) @SPRINGFIELDSCHEELS



### CAMPING & OUTDOOR FACILITIES







### **CAMPING**

There are a variety of camping opportunities at JEPC. Prairie Lake Campground has 84 sites, 19 of which are full hookup sites with sewer drops and water. The other sites all have electricity.

There are also nine cabins located in the campground. The cabins are located on the shore of Prairie Lake. The cabins have two rooms with the back room containing two bunk beds. The front room has a double bed, drop down table and a couple of chairs. All beds are equipped with mattresses but you must bring your own bedding (no cooking, pets or smoking inside the cabins). A concrete patio outside each cabin has a grill/fire pit and table. All cabins have electricity, ceiling fans, and a 1000-watt heater. The site also has an equestrian campground, Questing Hills, with 51 electric sites for equestrian camping only. Prairie Lake campground has 18 AA sites that have sewer drops and water hookups at the sites and an additional 64 class A sites. A shower building is available. Group campsites are also available with shelters.



### A PRIMITIVE CAMPING AREA

These areas at Jim Edgar Panther Creek has seven three-sided shelters to camp near or in for a fee of \$6 per night. Campers must travel approximately a quarter mile from the nearest parking lot to access the shelters. Reservations for campsites, cabins, and picnic shelters may be made at Camp.exploremoreil.com or call 866-716-6550

### **PICNICKING**

Sheltered picnic areas and restrooms are located at Prairie Lake (with fireplace), Gridley Lake, Drake Lake, Painter Pond, Geiss Pond, and the Prairie Lake day use area. Shelters can be reserved for a fee of \$50 or, if not reserved, they can be used on a first-come, first-serve basis. Groups of 20 or more must contact the office for a group use/activity permit. These areas may be reserved for a non-refundable fee through Camp.exploremoreil.com or call 866-716-6550.

### **DAY USE**

The park has shelters in the following day use areas: Prairie Lake (with fireplace), Gridley Lake, Geiss Pond, Painter Pond, and Drake Lake. These areas may be reserved for a \$50 non-refundable fee through Camp.ExploreMoreil.com.



### **RANGES & PLAYGROUNDS**

The Chuck Farmer Memorial Archery Range is conveniently located along Prairie Lake, with the shotgun range just down the road. Both ranges are open from dawn to dusk year round, except for during firearm deer season. The shotgun range is closed during IDNR Wingshooting Clinics, and is only for shotguns and targets. No slugs, rifles or pistols allowed, only shot shells. There is also a Playground area in Prairie Lake across from the Archery Range and a Soccer field with goals farther down the road.



# TATE PARK & WILDLIFE AREA PRAIRIE LAKE CAMPGROUND IM EDGAR PANTHER CREEK

(Water, sewer, electric) all other sites are electric only. Full Hookup - \$25 or \$17.50 for Seniors/Disabled

Electric Only - \$20 or \$15 for Seniors/Disabled Disabled Veteran/AFP - \$10 any night, any site.

 $\mathbb{S}$ 

62

63

# 29

69

SPEED LIMIT 10 MPH

CS

09

6

29

28

53

99

51

-74 # 46·

6/

72 71 68

75

57

 $\overline{c}$ 

One Way

PRAIRIE LAKE

Cabin - \$45 or \$40 for Seniors/Disabled Disabled Veteran/AFP - \$35 any night. Primative - \$6 or \$0 for Seniors/Disabled Disabled Veteran/AFP - \$0 any night.

Seniors/Disabled

No Discount on Firday, Saturday, Sunday.

# BOAT DOCKS **BOAT DOCKS**  $c_{2}$ 33 One Way 48 35 Camp Host 37 4 One Way **€** 84 41 Shower 8 One Way 82 Two Way Playground SPEED LIMIT 10 MPH Two Way + RV Dump Station Camp Host

18 20 22 Shelter # (1) 0 6 (L) (9)

(5)

= DISABLED CAMPSITE # = 50 AMP SITE SERVICE

(C

3

One Way

28 30

STREET ADDRESS:

39° 59' 19" N 90° 04' 13" W

8

34

27 #36

# 39

23

# 26

GPS LOCATION

PRAIRIE LAKE

90

50 SPEED LIMIT 10 MPH

45

80

78

8

Park Office (217) 452-7741

CHANDERVILLE, IL 62627 10149 COUNTY HWY 11

හි

23

SPEED LIMIT 10 MPH

D = TRASH DUMPSTER

+ = FULL HOOKUP

A = WATER HYDRANT V= TOILET BUILDING CIRCLED SITES ARE NOT RESERVABLE (FIRST COME, FIRST SERVED SITES)

# email: camphostjepc@hotmail.com

\$10. holiday premium charge on Memorial Day, July 4th, & Labor Day weekends

Reservations available only at CAMP.EXPLOREMOREIL.COM

1-866-716-6550



### WATER ACTIVITIES








### FISHING, BOATING, CANOEING

Sport fishing opportunities are available at Gridley Lake (25 acres), Prairie Lake (210 acres) and Drake Lake (35 acres). Several ponds within the site also have been renovated. Fish include largemouth bass, bluegill and green sunfish. In addition, Prairie Lake is stocked with muskie. Trolling motors are limited to Gridley and Drake Lakes. Prairie Lake has unlimited horsepower with a no-wake zone for the entire lake. Sail boats are allowed on Prairie Lake. Canoes/kayaks are allowed at all 3 lakes.



### KAYAKING DOS AND DON'TS

DO choose the right boat. There are boats rated for kayak racing and those that are strictly for recreational purposes. Some boats are meant for calmer waters and others for waves and open seas.

DON'T forget to check the weather forecast before heading out in the water. Storms can come up relatively quickly, and offshore winds can make it challenging to paddle back to shore.

DO let someone know where you're going and how long you plan to be out on the water.

DON'T touch or get too close to wildlife, as animals can be unpredictable and even dangerous.

DO dress for the water temperature and not the weather outside. This helps ensure your health if you intentionally or accidentally enter the water.

DON'T skip wearing a life jacket/buoyancy aid.

DO expect to get wet, even if you do not fall in. Splash up will occur from paddles and some water will get in the boat regardless.

DON'T forget to bring along some snacks and water.

DO bring a fellow kayaker along. Whether you're a novice or a seasoned professional, bringing a friend along ensures someone can go for help if you're involved in an accident or suffer an injury.





### **HUNTING GROUNDS**



### **HUNTING RULES**

The Sportsman's Digest is provided to ensure that regulations governing the use of our wildlife resources are available and understood. In addition, it is useful in acquainting visitors with common species and habitats in this area. Please check the specific regulations for species and program information.

### TREE STAND GUIDELINES

Only one tree stand or ground blind is allowed per deer permit holder.

Tree stands and ground blinds can be left unattended September 15 - January 31 otherwise all tree stands and ground blinds must be removed at the end of each day.

All tree stands and ground blinds must be legibly marked with with the owners name, address and phone number, or site assigned identification number.



### HUNTING GENERAL

JEPC offers a wide variety of hunting programs, all requiring a site windshield card, while some require additional permits and/or fees and some with restricted areas. Please check the specific regulation for species and programs. At JEPC, sportsmen have an opportunity to hunt squirrel, dove, pheasant, rabbit, quail, woodcock, snipe, coyote, raccoon, opossum, striped skunk, red fox, gray fox, wild turkey, and deer as described. Site issued hunting permits are available online at dnr.illinois.gov; go to hunting Jim Edgar Panther Creek. Each hunter is required to have a free windshield card. Non-toxic shot shells are required of hunters.

**Water Fowl Program** is a limited program that will be offered Saturdays and Wednesdays, Nov. 4, 2023 – Jan. 13, 2024.

Squirrel Electrical is by statewide season and hours. The use of either shotgun, .17 and .22 rimfire firearms, or muzzle-loading rifles is allowed. Hunters are required to obtain a free windshield card online. The Quail Management Unit is closed to squirrel hunting beginning Nov. 1 until the end of the rabbit season. The Control Pheasant Unit is open to rabbit hunting only after the CPHP ends without a special permit. Please check reporting requirements for the site permit.

Dove Humbing is Sept. 1-10. The number of dove hunters is restricted. The first five days' permits are issued from Springfield by completing a Dove Hunting application online. Days 6-10 - all spot allocations will be determined by a daily site drawing. Permit holders are required to check in by 10 a.m. the day of the hunt. Dove fields will be allocated by a daily drawing. Any remaining open spots will be filled by a daily lottery at 11 a.m. to fill the daily hunter quota. Hunting hours are from noon to 5 p.m. for days 1-5 and run noon to 6 p.m. for days 6-10. All hunters are required to wear a back patch provided at the time of check-in, and may hunt only the dove field assigned.

Shooting must occur within 10 feet of a stake in the field. All hunters must check out after each day's hunt. Beginning Sept. 11 through the end of the statewide season and hours, hunters are required to obtain a free windshield card online before hunting. While hunting in the sunflower fields, hunting is restricted to the field borders. Non-toxic shot size is restricted for all dove hunting to 6 steel or a ballistic equivalent size or smaller. From Nov. 1 until the end of the dove season the Quail Management Unit and the Controlled Hunting Management Units are closed to dove hunting, with the exception that hunters with "special permits" can harvest doves in season. Please check reporting requirements for site-issued permit.

**Upland Game Huntings** Huntable species are pheasant, rabbit, quail, and woodcock. JEPC has been divided into four management units for the hunting of upland game. These units are the West Open Unit, Quail Management Unit, Control Management Unit, and the East Open Hunting Unit. The regulations for each unit are different and hunters must comply with specific unit regulations and be aware of the unit boundaries to ensure compliance with site regulations. All upland game hunters are required to wear a Blaze Orange or Solid Blaze Pink Hat and Vest while hunting in all four management units. The Quail Management Unit is managed to optimize local population of quail, pheasant, and rabbit. To accomplish this goal it is important to reduce the hunting pressure on these local populations to avoid over-harvesting or pushing the game from habitat. Hunter quotas are limited to five parties of four (20 hunters total) each open hunting day. To regulate the number of hunters



permitted to hunt in the unit, a special permit must be obtained. This permit may be obtained by completing a free Upland Game Hunters permit application. Permits will be issued for every Tuesday and Saturday in November, December and January. Applicants may only submit one application per season. Hunters may apply until Aug. 30. A drawing will be held soon thereafter to issue permits. The Controlled **Hunting Unit** season dates are Nov. 4, 2023 through Jan. 13, 2024. The Controlled Program is closed on Mondays, Tuesdays and Christmas Day. The program is not offered on Nov. 17-19, 2023, and Nov. 30 - Dec. 3, 2023. A daily fee of \$34 for resident and \$39 for non-resident is charged for hunting in the controlled unit. Pheasants are released daily (Wednesday-Sunday) throughout the season to supplement wild populations. Reservations must be made to participate in the controlled pheasant area. The Department

will begin accepting controlled pheasant hunt applications on Aug. 5 via the internet. Go to DNR.illinois.gov and click on the hunting icon. Then look for pheasant hunting application forms. There will be a drawing for standby hunters at 8:45 a.m. to fill the hunter quota for the day. All hunters will be issued a controlled area back patch which must be worn while hunting. All hunters must remain in their designated field until 10 a.m. There will be one Youth Pheasant Hunt day Nov. 11, 2023. See Hunter Fact Sheet for details. Each youth participates with a supervising adult (there is no fee for this date). All youth need to be between the ages of 10 and 15 and must have completed the Hunter Safety Course. The West Open and the East Open Hunting units will follow state-wide seasons and hours for upland hunting. Hunters are required to obtain a free Windshield Card on the IDNR website: www.dnr.state.il.us/ lands/landmgt/programs/windshieldcard/ before hunting. Hunting is allowed only in the area designated on the map as Open Unit. Please check reporting requirements for site issued permit.

Deer Archery Humbings All statewide seasons and hours will be enforced. Hunters are required to obtain a free Windshield card online at the IDNR website: www.dnr.state.il.us/ lands/landmgt/programs/windshieldcard/ before hunting. Archery hunting is allowed in all four management units, except during Youth Firearm Deer season (Oct. 7, 8, 9, 2023) both Open units are closed to Archery hunting. Please check reporting requirements for site issued permit. Non-resident-archery deer hunters will be limited during portions of the 2023-2024 season at JEPC. IDNR will





permit a limited number of non-resident archery hunters to hunt at JEPC during the following periods:

First season: Oct. 20 - Oct. 26, 2023 Second season: Oct. 27 - Nov. 2, 2023 Third season: Nov. 3 - Nov. 9, 2023 Fourth season: Nov. 10 - Nov. 16, 2023

Deer Firearm Hunting All statewide seasons and hours will be enforced. JEPC is designated as a Special Hunt Area on the deer firearm permit application form and a JEPC permit (issued from IDNR/Springfield) is required to hunt. Hunting is allowed in all four management units. Hunters receiving a JEPC Special Hunter Permit will be sent a Site Permit. Hunters must also go online and get a windshield card.

First season: Nov. 17 - 19, 2023. Second season: Nov. 30 - Dec. 3, 2023.

Youth Firearm Deer Huntings JEPC offers a limited youth firearm lottery season for Deer Oct. 7, 8, 9, 2023. For a chance at a permit you must submit a postcard to the site office with the youth's name, address, date of birth, phone number and customer ID number.

Mozzle Loader Deers Allowed only in the two Open Units with a JEPC muzzle loader permit Dec. 8, 9, 10, 2023. Archery hunters are also allowed at this time. All hunters must wear blaze orange/blaze pink.

Wild Turkey Hunting - Spring Shotgum: JEPC is designated as a Special Hunt Area on the Spring Wild Turkey Application form and a JEPC permit (issued from IDNR/ Springfield) is required to hunt. State-wide seasons and hours

### Petersburg

welcome you to our shops and businesses

**Menard County Tourism** 

Inside the Riverbank Lodge www.visitmenardcounty.com

Riverbank Lodge

522 S. 6th Street, Petersburg 217-632-0202 www.riverbanklodge.com

Hand of Fate Brewing Co.

107 E. Douglas Ave., Petersburg 217-691-1098 handoffatebrewing.beer

West of Wise Winery

14096 State Highway 97, Petersburg 502-758-2033

www.westofwise.com Open Wed-Sun 12:00-5:30pm

Relax. Get Away, Enjoy the Fresh Air and Visit Menard County! For more information, check out the website at www.VisitMenardCounty.com or our Facebook page.



will apply. Hunting is allowed in all four management units. Hunters receiving a JEPC Special Hunt permit will be sent a Site Permit. Participants must go online to get a wind-shield card. Mushroom hunting will be allowed after 1 p.m.

Wild Turkey Hunting - Fall Shotguns JEPC is designated as a Special Hunt Area on the Fall Wild Turkey application form and a JEPC permit (issued from IDNR/ Springfield) is required to hunt in all units. Hunters receiving a JEPC Special Hunt Permit must go online and get a winshield card. Please check the reporting requirements for the site issued permit.

Wild Turksy Elunting - Fall Archerys Hunters are required to obtain a free windshield card online at www. dnr.state.il.us/lands/landmgt/programs/windshieldcard/ in addition to the Fall Archery Permit. State-wide season and hours apply. Hunting is allowed in all four management units. Please check reporting requirements for site issued permit.

Furbearer Floriday Huntable species are raccoon, opossum, striped skunk, red fox, and coyote by statewide seasons and hours. Hunters are required to obtain a free windshield card online before hunting. The use of .17 and .22 rimfire firearms is permitted from sunset to sunrise only during fox and raccoon season. Hunting is allowed in all four management units. Coyotes can only be hunted with dogs from Jan. 16 to April 1. Please check reporting requirements for site-issued Windshield card. Furbearer trapping is allowed by special permit. The trapping drawing is held in October. Six trapper permits are drawn per year.

Reporting Requirements for Site Issued Wind-

**shield Cards** Windshield cards must be displayed in the windshield of vehicle while hunting. Also, the hunter must cut the bottom portion of the windshield card and carry on their person while afield. All hunters are required to record hunting and harvest data on the back side of the free site Windshield card as well as online. Failure to report the site windshield card will result in forfeiture of next season's hunting rights at JEPC.

Window permits may be obtained at: www.dnr.state.il.us/

lands/landmgt/programs/windshieldcard/.

### HUNTER'S SAEFTY PROTOCALS

**Millions of Elimiens** take to forests and fields every year. Seasoned hunters and novices alike can benefit from revisiting some safety procedures before their first outing this season.

**Weather** should be a consideration whenever people spend a significant amount of time outdoors. Hunters typically leave before dawn and arrive home after dusk. Hypothermia is a very real risk for hunters who may be out in snow or wet conditions. It's possible to get hypothermia by overdressing as well. Sweating and then being exposed to dropping temperatures puts people at risk for hypothermia. Hunters should dress in layers with moisture-wicking materials and a water-repellant outer layer. In addition, check the weather forecast before heading out as a last second precautionary measure.

**Etrearm Safety** is a critical component of safe hunting. Hunters use rifles, shotguns and other firearms. Each gun is different, so hunters need to familiarize themselves with new firearms before using them. The following are some additional firearm safety tips, courtesy of State Farm Insurance and Southern Land Exchange.

- Always treat a firearm as if it is loaded.
- % Keep your finger off the trigger until ready to shoot.
- So Only point at what you plan to shoot.
- % Clearly identify your target and what is beyond it.
- % Fire within the zone-of-fire, which is the 45-degree area directly in front of each hunter.
- % Firearm chambers should be emptied when guns are not in use. €
- & Use appropriate ammunition.



- % Never modify or alter the gun.
- So Never cross a fence, jump a ditch or climb a tree with a loaded gun.
- & Never rely on a gun's safety.

**Additional Safety Tips** Hunters should always let others know where they will be when leaving in the morning. If something should happen, people back home can alert authorities if something goes awry. Always check equipment and maintain it properly. Equipment should include gear colored in hunter's orange. That extends to dogs if they are accompanying hunters on a trip. This makes hunters more visible to other hunters. Also, carry a first aid kit, a charged mobile phone or a satellite phone to maintain contact with others in case of emergencies.



# Welcome to the City of Beardstown Home of the Lincoln Courtroom Site of the famous Almanac Trial



### List of Events for 2023-2024

Family Friday Fun Nights in Art Zeeck Park Sept. 8th & Oct. 13th, 2023. May 10th, Jun. 14th, Jul. 12th, Aug. 9th & Sept. 13th, 2024

First Friday Sounds on the Square Oct. 6th, 2023. May 3rd, Jun. 7th, Jul. 5th, Aug. 2nd, & Sept. 6th, 2024.

Beardstown Fall Fun Festival Sept. 22nd-24th, 2023

Nov. 25th. 2023

New Year's Eve Ball Dec.31st, 2023

River Rat Golf Classic
Date TBD

Alumni Weekend May 24th-26th, 2024

<u>Beardstown High School Graduation</u> *May 26th, 2024* 

Brown Bag Lunch in Art Zeeck Park Jun. 5th, 12th, 19th, 26th, 2024

4th of July Celebration at Roy Roberts Park Jul. 4th. 2024

Color Dash 5k Run Date TBD

First Friday Shop Crawls first Friday of each month from 6-8 pm









Old Lincoln Courtroom & Museum 101 W. 3rd St.

Apr thru Nov; Mon thru Sat: 10 am - 4 pm 217.323.3225 or 217.248.6053 www.lincolninbeardstown.org

City Hall 105 W. 3rd St. 217.323.3110 www.cityofbeardstown.org

Less than 23 miles from Jim Edgar Panther Creek Park • Watermelon Capitol of the U.S.!

For information on hotels, restaurants and services call 217.323.3271 or go to www.beardstownil.org

Tim Harris, Mayor • Brian "Petie" Ruch, City Clerk • Karen Whitlow, Treasurer Alderpersons: Chris Baer, Lisa Buhlig, Ron Culves, Mary Davis, Eric Harbin, Keith Schramm, Dawn Seward, Shawn Taylor